Archaeologia Polona, vol. 57: 2019, 197-211 PL ISSN 0066-5924 DOI:10.23858/APa57.2019.014

Podlesie, Site 6 – the First Obsidian Inventory of the Linear Pottery Culture Communities from the Połaniec Basin

Marcin Szeliga⁴, Michał Przeździecki^b and Artur Grabarek^c

The article includes the presentation and preliminary characterisation of the obsidian inventory obtained during the five research seasons (2014–2018) at the site in Podlesie, Staszów district, Świętokrzyskie voievodship. Currently, it is one of the largest collections of artefacts of this raw material related to the Linear Pottery culture (104 examples), and at the same time the first obtained from the Polaniec Basin mesoregion. In the light of the current state of research, it is also one of the few inventories of this culture (outside the Rzeszów settlement cluster), in which the share of obsidian exceeded 4%. Its homogeneous nature and large size, as well as the obtained radiocarbon dates, to a very significant extent supplement the current knowledge about the initial phase of the Neolithic obsidian influx into the Upper Vistula basin area, at the end of the 6th millennium BC.

KEY-WORDS: Linear Pottery Culture, music-note and Želiezovce phases, radiocarbon data, obsidian, processing, Upper Vistula basin.

INTRODUCTION

The inflow of obsidian into the areas on the northern side of the Carpathians and Sudetes is documented for the Older and Middle Stone Age (e.g. Kostrzewski 1930: 95–96; Biró 1985: Fig. 1; Ginter 1986; Szeliga 2002; Hughes *et al.* 2018). The greatest intensity of this phenomenon, however, took place in the Neolithic period, closely tied with the Danubian cultural groups, which maintained intensive contacts with the Transcarpathian zone throughout the whole period of its development. In the light of the current state of knowledge, the Neolithic import of obsidian into the Vistula and

^a Institute of Archaeology, Maria Curie-Skłodowska University in Lublin, 4. M. C.-Skłodowska sq, 20-031 Lublin, Poland, e-mail: marcin.szeliga@poczta.umcs.lublin.pl ORCID: 0000-0002-5185-073x

^b Institute of Archaeology, University of Warsaw, 26/28 Krakowskie Przedmieście st., 00-927 Warsaw, Poland, e-mail: przezdziecki@uw.edu.pl ORCID: 0000-0002-8605-3941

^c Institute of Archaeology, University of Warsaw, 26/28 Krakowskie Przedmieście st., 00-927 Warsaw, Poland, e-mail: a.grabarek@uw.edu.pl ORCID: 0000-0003-2670-4519

Oder river basins lasted almost continuously from the end of the 6th to about the middle of the 4th millennia BC, with a varying degree of intensity and involving a various forms of inflow (e.g. Kozłowski 1970: 89; Kaczanowska 1980; 1985: 65; Szeliga 2007; 2009; Wilczyński 2010). Particularly interesting is the initial phase of this phenomenon, taking place during the development of the Linear Pottery culture (here-inafter LBK) and by far represented by the largest number of inventories, which also represent the most extensive range of territorial spread (Szeliga 2009: Fig. 1; tab. 1). This article, including the presentation and preliminary characterisation of the first so-dated obsidian inventory from the Połaniec Basin, is a small but quite significant contribution to the study of the whole phenomenon of the inflow of this exotic material and its processing by the early agricultural communities settled in the Upper Vistula basin at the end of the 6th millennium BC.

THE INFLOW OF OBSIDIAN DURING THE LBK DEVELOPMENT

The Neolithic inflow of obsidian into the areas located to the north of the Carpathians was initiated in the classical (music-note) phase of the LBK, and intensified in the late – Želiezovce stage of its stylistic development (e.g. Kaczanowska 1971: 12–13; 1976: 38; Godłowska 1976: 91–92; Kulczycka-Leciejewiczowa 1979: 85; Kadrow 1990a: ryc. 24: a–i; 26: c; Szeliga 2007: Abb. 1; 2009: 298–304). Currently several dozen sites dated to this period are known in those areas, where the products made of this raw material have been found. The vast majority of them create a several distinct clusters in the upland loess zone of southern and south-eastern Poland (Przemyśl, Rzeszów, Targowisko and Brzezie, Cracow-Nowa Huta and Sandomierz regions). Less numerous are sites located outside this area, sometimes at a very large distance from it (Szeliga 2009: Fig. 1).

Despite the large number of inventories (territorially scattered), the amount of obsidian products is generally small, ranging from a single specimens to several dozen examples (Szeliga 2009: tab. 1). Only few sites from the Upper Vistula basin have provided assemblages containing over a dozen pieces (e.g. Rzeszów, site 16, Brzezie, site 17; see Kadrow 1990a: 33; Wilczyński 2014: 500), and even over 200 artefacts (e.g. Cracow-Olszanica, site 4; see Milisauskas 1983: tab. 4). Regardless of the size of particular inventories, the percentage of obsidian in the structure of their raw material is usually very low and does not exceed 2–3%, and only sporadically reaches higher values (e.g. Kozłowski 1970: tab. I; Godłowska 1982: 153; Milisauskas 1986: 145; Kaczanowska *et al.* 1987: 94; Michalak-Ścibior and Taras 1995: tab. V; Wilczyński 2014: tab. 2). This points to the minimal, practically irrelevant importance of this material for production, and thus – to its inflow into particular settlements without economical justification. Only some of the inventories of the material from the Rzeszów settlement cluster

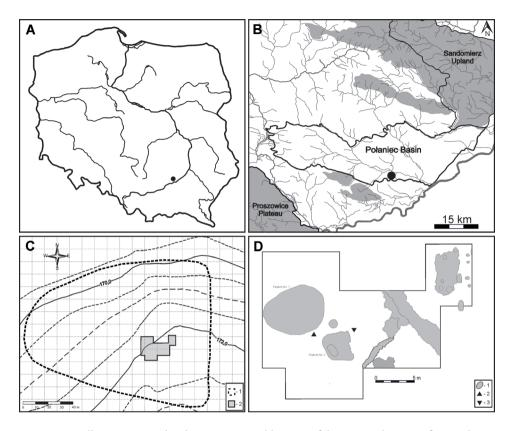


Fig. 1. Podlesie, site 6. Analysed area: A – general location of the site; B – location of site within the Połaniec Basin (by Kondracki 2002); C – the extent of the site in the context of the site grid (1) with area excavated in 2014-2018 (2); D – location of LBK features (1) and dated ceramic samples (2 – sample PDL6_A; 3 – sample PDL6_B); features No. 1 and 2 – features with obsidian artefacts. Prepared by A. Grabarek and M. Szeliga.

deviate from this situation. In these, the percentage of obsidian exceeds many times the values known from other areas and keeps a high frequency throughout the entire LBK development period (e.g. Kraczkowa, site I, Rzeszów, sites 16 and 34, Zwięczyca, site 3; see Kulczycka-Leciejewiczowa 1979: tab. 5, ryc. 26; Kaczanowska 1985: Abb. 22; Kadrow 1990a: Fig. 24a–e; 26c; 1990b: Fig. 14a–c; Pelisiak 2014: tab. 14). These data indicate a completely different significance of the obsidian in local processing, justifying the perception of local LBK communities as one of its most important recipients and users, most likely mediating and controlling its redistribution to more remote settlement centres (Szeliga 2009: 298–299).

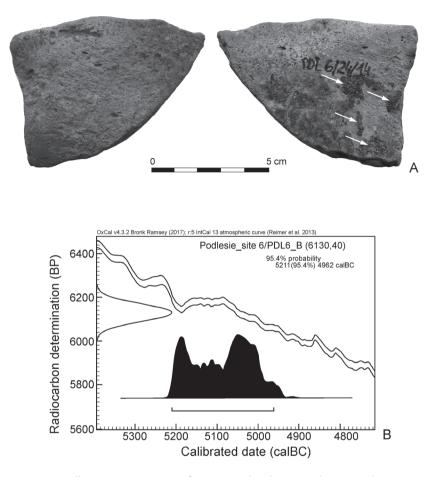


Fig. 2. Podlesie, site 6. Fragment of a LBK vessel with preserved organic substance – sample PDL_B (A) and the calibration curve of 14C date obtained on its basis (B). Prepared by M. Szeliga.

The current analysis of the findings indicates that obsidian was flowing into the southern Poland LBK settlement centres in the form of natural concretions (e.g. Kozłowski 1970: 89; Godłowska 1982: 92; Kaczanowska 1985: 65; Szeliga 2009: 303). Although the results of previous chemical analyses confirm the presence of products made of both Slovak (*Carpathian 1*) and Hungarian (*Carpathian 2*) varieties of this raw material in such dated inventories (Milisauskas 1983: 172; 1986: tab. 92), it seems that the obsidian from the Slovak outcrops was the most important. This is indicated by the recent results of the Prompt Gamma Activation Analysis, carried out for a series of products from Kuyavia and Podkarpacie, allowing identification of the origin of the raw material with the areas near Cejkov and Kašov in south-eastern Slovakia (Kabaciński et al. 2015: 10-12). They correspond to the results of geochemical analyses of obsidian artefacts originating from Czech inventories (Burgert et al. 2016: Obr. 4-5), as well as the findings of A. Přichystal and P. Škrdla (2014: 224), justifying the location of the most important obsidian outcrops exploited in prehistory in a small area between Brehov, Cejkov and Zemplín.

In the context of the presented data, the collection obtained in recent years on the site 6 in Podlesie, Staszów district, Świętokrzyskie voievodeship clearly stands out. It is currently one of the largest LBK obsidian inventories (104 artefacts), and the first one obtained by excavation in the Połaniec Basin. The large number of items and presumably homogeneous nature, as well as the possibility of precise dating of this collection make this assemblage quite unique in the context of other LBK findings and inventories known from the Upper Vistula Basin.

THE LBK SETTLEMENT IN PODLESIE

Site No. 6 in Podlesie is located in the central part of the Połaniec Basin, a part of the Małopolska Upland (Kondracki 2002: 269–270). It occupies a fragment of the southern, gentle slope and the edge of the Wschodnia river valley (Fig. 1A-C). It is based on Pleistocene clays from the Sanian and Odranian glaciations and diluvial sediments covering the Miocene Cracow loams. The current soil cover is formed by lessive soils. Based on the results of surface and geophysical surveys, as well as drilling, the size of the site is estimated at about 2 ha (Fig. 1C).

The site was accidentally discovered in 2009 by one of the villagers. Since 2014, it has been the subject of systematic excavations under the direction of Artur Grabarek from the Institute of Archaeology at the University of Warsaw. So far, a total area of 3.8 ares has been examined, where 10 immobile features were discovered and explored. The research was carried out manually, with the use of hoes, and the feature fills were partially floatated or screened. The research methodology applied allowed a very large collection of artefacts to be obtained. These finds consist of a total number of approximately 14.500 products of various categories, mainly ceramics, and to a lesser extent flint artefacts (Przeździecki et al., in print). All features and all artefacts are related to the LBK. The analysis of technological features and stylistics of the ceramic's ornamentation allows for the chronological location of the whole collection at least between the classical section of the music-note phase and the early stage of the Zeliezovce phase (i.e. NII – ŽI; see Pavúk 1969: 275–277; Kadrow 1990a: 62), with a clear quantitative dominance of materials decorated in classical and late music-note style. This classification corresponds very well with the occurrence of single fragments of vessels deco-

rated in the manner typical for the Eastern-Linear groups, mainly for the Kapušany-Tiszadob group and the Bükk culture (Przeździecki *et al.*, in print).

CHRONOLOGICAL DATA

The site's absolute chronology was determined on the basis of two organic samples, macroscopically similar to birch tar (Fig. 2A), obtained from two diagnostic fragments of thin-walled LBK vessels, originating from the cultural layer in different parts of the excavation trench from a depth of about 80 cm, in the vicinity of feature No. 2 (Fig. 1D). Both samples were dated using the AMS technique at the Poznań Radiocarbon Laboratory. The following dates were obtained: a/ 4710 ± 50 BP; b/ 6130 ± 40 BP (Tab. 1, Fig. 2B). The first of these dates should be rejected as definitely too late for LBK, presumably because of the organic matter contamination or from the small content of carbon (Tab. 1). The second date would fall in the chronological frames defined for the LBK music-note phase in south-eastern Poland (Czekaj-Zastawny 2008: 116). This date therefore documents the settlement of the site by communities of this culture, as well as the inflow and use of obsidian resources at least at the end of 6th millennium BC (Fig. 2B). It also corresponds with radiocarbon dates of obsidian inventories originating from various settlement centres of this culture, in the Rzeszów area (Zwięczyca, site 3, feature No. 36; see Debiec 2014: 107-108; Pelisiak 2014: tab. 21), as well as in the Cracow region (Brzezie, site 17, features No. 238 and 377; see Czekaj-Zastawny 2008: tab. I; Wilczyński 2014: tab. 3) and Sandomierz region (Tominy, site 6, feature No. 108; see Szeliga 2017: tab. 1, Fig. 6: 3).

OBSIDIAN INVENTORY

The assemblage presented here of obsidian products contained a total number of 104 artefacts, constituting about 4.79% of the whole raw material structure of the lithic inventory (Fig. 3A). The vast majority of them were discovered within non-feature cultural layers, and 31 specimens during the exploration of the features No. 1 (17 pieces) and No. 2 (14 pieces). In spite of the context of most of the finds, their relation to the LBK is not in doubt, due to the homogeneous nature of all historical materials (including ceramics) obtained from the site during the previous research.

The analysed products reveal a considerable degree of differentiation of their macroscopic properties, above all the colour and transparency. By far, the most numerous group are artefacts made of black material, often in material with a streaked internal structure, translucent only in the thinnest, edge parts. They are complemented by much less numerous specimens made of a transparent material of grey or grey-black

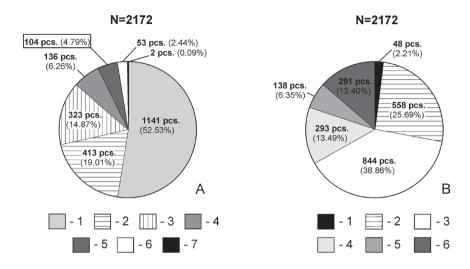


Fig. 3. Podlesie, site 6. Cumulative structure of flint and obsidian artefacts obtained in 2014-2018 (after Przeździecki *et al.*, in print): A – raw material structure (I – Jurassic-Cracow flint;
2 – Świeciechów flint; 3 – Chocolate flint; 4 – Undefined (burned) flint; 5 – Obsidian; 6 – Erratic flint;
7 – Banded flint); B –morphological structure (I – cores; 2 – blades and their fragments; 3 – flakes;
4 – chips; 5 – sherds; 6 – retouched tools).

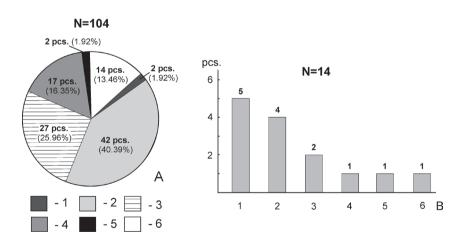


Fig. 4. Podlesie, site 6: obsidian inventory structure A – morphological differentiation of the collection (I - cores; 2 - blades and their fragments; 3 - flakes; 4 - chips; 5 - sherds; 6 - retouched tools); B – typological differentiation of the tools (I - retouched blades; 2 - endscrapers; 3 - blades with lateral retouch; <math>4 - truncated blade; 5 - scraper; 6 - perforator). Prepared by M. Przeździecki.

Symbol of sample	Laboratory, number of sample	14C data [BP]	Kind of sample	Calibration – after Ramsey 2013		
				68.2% probability	95.4 % probability	Comments
PDL6_A	Poz-102101	4710 ± 50	Wood tar	3627–3589 BC (17.1%)	3634–3552 BC (29.3%)	
				3528–3498 BC (14.7%)	3541–3484 BC (21.7%)	* small, 0.12 mg C
				3454–3377 BC (36.4%)	3475–3370 BC (44.4%)	
PDL6_B	Poz-101824	6130 ± 40	Wood tar	5206–5162 BC (20.6%)		
				5136–5130 BC (2.1%)	5211–4962 BC (95.4%)	
				5120–5107 BC (4.3%)		
				5080–4997 BC (41.3%)		

Table 1. Podlesie, site 6. Juxtaposition and calibration of obtained 14C dates. Prepared by M. Szeliga.

colour. This differentiation may indicate the origin of the raw material from various Slovak-Hungarian outcrops (Williams-Thorpe *et al.* 1984: 183).

In terms of techno-typology, three basic categories of products can be singled out in the presented inventory, containing:

- a/ debitage products, including cores, blades, flakes and chips (88 specimens in total 84.62%),
- b/ debitage modification products, represented by retouched tools (14 examples 13.46%; see: Fig. 4A),
- c/ unspecified destructed sherds, including two (1.92%) non-characteristic, polyhedral fragments with a difficult to determine technological origin.

Within the first of the distinguished categories, cores are represented only by two small and heavily exploited artefacts: a flat bipolar splintered piece with cortical background (dimensions: 23 [height] x 14 [width] x 6 [thickness] mm; Fig. 5: 2) and a slightly larger (31 x 23 x 25 mm), regular single-platform blade core (Fig. 5: 1). Its flaking surface (located on the wider side of the concretion) is characterized by a small horizontal convexity and a clear incline at the base. The well-planned layout,

morphological coherence and above all – the lack of hinge points and blades tendency to incurve in distal part (so-called *overshot forms*), indicate a high level of the knapper's skills (no errors, control of the knapped blanks parameters). The platform preparation method has a characteristic division into a passive and active zone (see Was 2005: 131, fig. 56). The first of them is formed by large, but gently wedged scars with a concentric arrangement, resulting from several percussions from the left side of the core. In turn, the range of the active platform zone is determined by short and very fine scars with hinged ends, overlapping in a small area within the edge part of the platform (Fig. 4: I). Probably the unfavourable angular relations between the flaking surface and the platform were the main reason for refraining from further blank exploitation, and consequently abandoning the core. The attempt to correct the core angle, although technically possible, was probably unprofitable, entailing a radical shortening of an already very small core.

The largest group are blades and their fragments (42 artefacts – 40.38%, see: Fig. 4A). They are represented only by medio-lithic or sub-microlithic examples, usually without cortex, with uni-directional dorsal pattern (Fig. 5: 6–16). Whole blades and proximal fragments have multi-scar butts, prepared by means of several precise percussions on the flaking surface, while the values of the core angle oscillate around 90°–95°. Attention is also drawn to the relatively large (laterally spread), though slightly arched bulbs, often co-occurring with a characteristic flaw in the form of a small scar (Fig. 5: 7–8, 12). These features are closely related both to the method of exploitation (i.e. the implementation of the serial debitage concept), as well as the technique of applying the impact force, most likely by indirect percussion using a soft punch (e.g. Iznian *et al.* 1999: 32). Particular attention is paid to a set of 14 fragments of regular, most probably intentionally broken, blades. They are characterized by the presence of more or less visible areas of damage of the edges, sometimes accompanied by single, very fine scars, usually occurring flatly on one of the edge surfaces (Fig. 5: 6, 9–10, 12–13). The nature, degree of intensity and repeatability of recorded macro-traces suggest their utilitarian genesis, justifying their interpretation as functional tools, probably used for activities of a similar nature. Planned micro-wear analyses probably will enable the verification of this hypothesis.

A slightly less numerous group are flakes (27 artefacts) and chips (17 specimens), comprising a total of 42.31% of the analysed collection (Fig. 4A). They are mostly of non-characteristic form, revealing a high degree of morphological and metric variations. The vast majority of them are pieces completely devoid of the cortex surfaces or with small areas of cortex on the upper surface. This group includes both the products of blade or flake core preparation (Fig. 5: 3), as well as their repairs during the exploitation of the blanks, related in particular to the core's angle correction (Fig. 5: 4) and the remains of unsuccessful blade knapping (Fig. 5: 5).

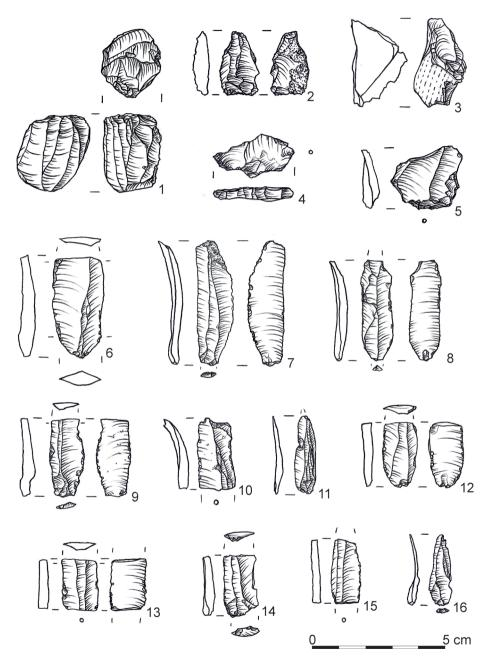


Fig. 5. Podlesie, site 6: selection of the obsidian finds obtained from non-feature layers (1–3, 5, 7–8, 10–12, 15–16), feature No. 2/2014 (4, 6, 9) and feature No. 1/2014 (13–14): 1– blade core; 2-bipolar splintered piece; 3–5 – flakes; 6–16 – blades. Drawing by A. Pałasz.

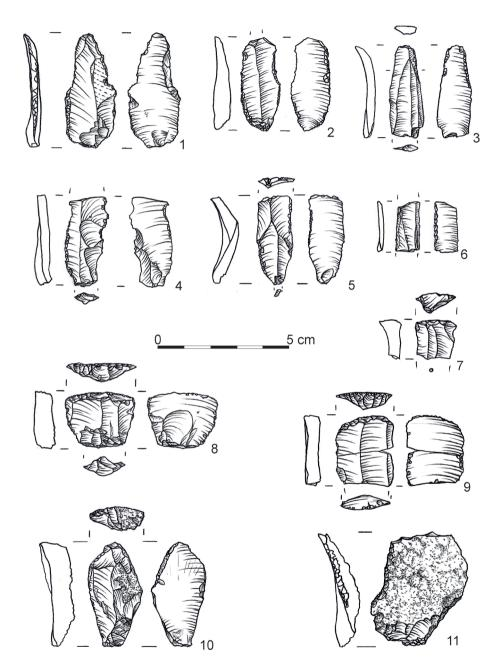


Fig. 6. Podlesie, site 6: selection of the obsidian finds obtained from non-feature layers (1, 3–4, 6–9, 11), feature No. 2/2014 (2, 10) and feature No. 1/2014 (5): 1 – perforator; 2–4, 6–retouched blades; 5 – truncated blade; 7–10 – endscrapers; 11 – scraper. Drawing by A. Pałasz.

Debitage modification products are represented by 14 morphological tools, representing about 13.46% of all obsidian finds (Fig. 4A). This collection, despite its small size, is characterized by a fairly large degree of typological diversity. The most numerous group are retouched blades (7 examples, Fig. 4B) made of blanks from the advanced phase of the exploitation of single platform cores, most often from non-cortical specimens (Fig. 6: 2–4). They do not reveal any regularity in the distribution, course or formation manner of the particular edges, including pieces with straight or convex edges, retouched on various section lengths (Fig. 6: 3–4, 6), as well as examples with various notches (Fig. 6: 2). A smaller group are endscrapers (4 artefacts, Fig. 4B), made on two regular scar blades (Figures 6: 7, 9), on a massive, partially cortical crested blade (Fig. 6: 10) and on a flake (Fig. 6: 8), originating from the blade-core flaking debitage surface reduction (resulting from unsuccessful blade percussion of the striking platform side, the so-called IIIBI flake, see: B. Balcer 1975: 82). The other retouched tools are represented by single specimens: a regular truncated blade (Fig. 6: 5), a scraper on a massive, cortical flake (Fig. 6: 11) and a perforator with hardly formed point (Fig. 6: 1).

CONCLUSIONS

The results of the conducted analyses indicate the homogeneous nature of the obsidian collection from Podlesie, in terms of stylistics, technology and typology, at the same time revealing very important convergences with the flint material produced by the site (Przeździecki et al., in print). That justifies the interpretation of the entire inventory as chronologically and culturally homogeneous in relation to the LBK settlement of the site at the end of the 6th millennium BC. The obtained results correspond also with the results of other analyses of obsidian inventories from the area of the Upper Vistula basin. Clear convergences are readable both in the general structures of inventories, as well as the frequency of particular categories of products, in each case including the dominance of debitage and generally very low or even minimal content of cores (Milisauskas 1983: tab. 1; Kaczanowska 1985: Abb. 23–24; Pelisiak 2014: tab. 14). On the other hand, a differentiating feature is the proportion of retouched tools in the analysed collection (14 specimens - 13.46%, see: Fig. 3A-B), comparable only with a very few other inventories, i. a. Cracow-Olszanica (Milisauskas 1986: tab. 93-94). The occurrence of this category of products at LBK sites is usually limited to a maximum of several artefacts (e.g. Kadrow 1990a: fig. 26: a; Pelisiak 2014: tab. 14–15; Wilczyński 2014: 500).

Similarities to other LBK obsidian inventories are also seen at the level of the general scope of this raw material processing and basic production trends, and to a lesser extent also the forms of its inflow. The low percentage of cortical pieces in the analysed collection suggests that obsidian reached the inhabitants of the Podlesie settlement in the form of prepared blade cores that were subjected to a complex processing on the

spot, oriented to the production of regular, though small, blanks. An analogous range of production activity is visible in the case of all the most-important inventories known from southern and south-eastern Poland (Szeliga 2009: 302–305). Possible differences can only be related to the form of obsidian inflow into local settlements, documented – in the case of the Cracow and Rzeszów clusters – in the form of natural concretions. It seems that these differences do not have any significant economic importance. In addition, the lack of nodules of this raw material in the Podlesie site may result only from the present small degree of its examination.

In the view of low degree of exploration of the Podlesie settlement, *a fortiori* the high percentage of obsidian should be emphasized, reaching the value of 4.79% (Fig. 3A). Although this proportion reflects its marginal economic significance in the local processing and tool production, it significantly exceeds the obsidian percentage in almost all LBK inventories known from the areas between the Sandomierz Upland, Proszowice Plateau and Miechów Upland (e.g. Godłowska 1976: 91-92; Kulczycka-Leciejewiczowa 1979: Fig. 26; Kaczanowska 1985: Abb. 22; Michalak-Ścibior and Taras 1995: tab. V; Szeliga 2008: Fig. 12). Currently, the only known inventory of higher obsidian percentage in the collective raw material structure originates from site No. 41 in Cracow-Nowa Huta-Krzesławice (about 10.7%), but it is entirely related to the younger, Żeliezovce phase of this culture development (Godłowska 1982: 153). Therefore, the presented collection from Podlesie is the second LBK inventory (connected probably mainly with the music-note phase of its development), located outside the Rzeszów settlement cluster, in which the percentage of the obsidian exceeded the level of 4% (Szeliga 2009: Fig. 3). The discussed site is also the only excavated LBK settlement within the Połaniec Basin, and the acquired material culture assemblage is the only evidence confirming the influx of obsidian at the end of the 6th millennium BC. Whether the percentage of obsidian in Podlesie reflects the actual scale of its import and high economic importance for the local LBK communities, or is "only" the effect of applying high methodological standards during fieldwork, is currently an open question, which undoubtedly requires verification in the course of further research. Irrespective of this, the acquisition of the first and also so numerous obsidian inventory from the Połaniec Basin, along with the radiocarbon dates referring to this material, significantly supplements the current knowledge of the initial phase of obsidian inflow into the Upper Vistula basin in the Neolithic, dated at least at the end of the 6th millennium BC.

ACKNOWLEDGEMENTS

The radiocarbon analyses were financed by the National Science Centre in Poland (OPUS 10; DEC-2015/19/B/HS3/01720).

Translated by Tomasz Myśliwiec

REFERENCES

- Balcer, B. 1975. Krzemień świeciechowski w kulturze pucharów lejkowatych. Eksploatacja, obróbka i rozprzestrzenienie. Wrocław-Warszawa-Kraków-Gdańsk.
- Biró, K.T. 1985. Distribution of Obsidian from the Carpathian Sources on Central European Paleolithic and Mesolithic Sites. *Acta Archaeologica Carpathica* 23: 5–42.
- Burgert, P., Přichystal, A., Prokeš, L., Petřík, J. and Hušková, S. 2016. Původ obsidiánové suroviny vpravěku Čech. *Archeologické rozhledy* 68: 224–234.
- Czekaj-Zastawny, A. 2008. Osadnictwo społeczności kultury ceramiki wstęgowej rytej w dorzeczu górnej Wisły. Kraków.
- Debiec, M. 2014. Zwięczyca 3. Eine bandkeramische Siedlung am Wisłok. Rzeszów.
- Ginter, B. 1986. Obsidianimporte im Spätpaläolithikum und Mesolithikum in Südpolen. In B. Chropovský (ed.), *Urzeitliche und Frühistorische Besiedlung der Ostslowakei in Bezug zu den Nachbargebieten*, 71–76. Nitra.
- Godłowska, M. 1976. Próba rekonstrukcji rozwoju osadnictwa neolitycznego w rejonie Nowej Huty. *Materiały Archeologiczne Nowej Huty* 5: 7–180.
- Godłowska, M. 1982. Nowohucki zespół osadniczy na tle wpływów południowych we wczesnym i środkowym neolicie Małopolski. *Wiadomości Archeologiczne* 47: 143–160.
- Hughes, R.E., Werra, D. H. and Sulgostowska, Z. 2018. On the sources and uses of obsidian during the Paleolithic and Mesolithic in Poland. *Quaternary International* 468: 84–100.
- Iznian, M-L., Reduron-Ballinger, M., Roche, H. and Tixier J. 1999. *Technology and terminology of Knapped Stone*. Nanterre. Préhistoire de la pierre taillée 5.
- Kabaciński, J., Sobkowiak-Tabaka, I., Kasztovszky, Zs., Pietrzak, S., Langer, J. J., Biró, K. T. and Maróti, B. 2015. Transcarpathian influences in the Early Neolithic of Poland. A case study of Kowalewko and Rudna Wielka sites. *Acta Archaeologica Carpathica* 50: 5–32.
- Kaczanowska, M. 1971. Krzemienne materiały kultur neolitycznych pochodzenia południowego z terenu Nowej Huty. In J.K. Kozłowski (ed.), Z badań nad krzemieniarstwem neolitycznym i neolitycznym, 10–24. Kraków.
- Kaczanowska, M. 1976. Uwagi o kontaktach między terenami Małopolski i Słowacji w neolicie i eneolicie w świetle importów surowców kamiennych. *Materiały Archeologiczne* 16: 37–41.
- Kaczanowska, M. 1980. Uwagi o surowcach, technice i typologii przemysłu krzemiennego kultury bodrogkereszturskiej i grupy Lažňany. *Acta Archaeologica Carpathica* 20: 19–56.
- Kaczanowska, M. 1985. Rohstoffe, Technik und Typologie der Neolithischen Feuersteinindustrien im Nordteil des Flussgebietes der Mitteldonau. Warszawa.
- Kaczanowska, M., Kozłowski, J. K. and Zakościelna, A. 1987. Chipped Stone Industries of the Linear Band Pottery Culture Settlements in the Nowa Huta Region. *Przegląd Archeologicz*ny 34: 93–132.
- Kadrow, S. 1990a. Osada neolityczna na stan. nr 16 w Rzeszowie na Osiedlu Piastów. *Sprawozdania* Archeologiczne 41: 9–76.
- Kadrow, S. 1990b. The Rzeszów Settlement Microregion in Neolithic. *Acta Archaeologica Carpathica* 29: 33–70.
- Kondracki, J. 2002. Geografia regionalna Polski. Warszawa.
- Kostrzewski, J. 1930. Obsidian Implements found in Poland. *Man. A Monthly Record of Anthropological Science* 30: 95–98.
- Kozłowski, J. K. 1970. Z badań nad wytwórczością krzemieniarską w kulturze ceramiki wstęgowej rytej. In J. K. Kozłowski (ed.), *Z badań nad kulturą ceramiki wstęgowej rytej*, 73–94. Kraków.

- Kulczycka-Leciejewiczowa, A. 1979. Pierwsze społeczeństwa rolnicze na ziemiach polskich. Kultury kręgu naddunajskiego. In W. Hensel and T. Wiślański (eds), *Neolit*, 19–165. Wrocław-Warszawa-Kraków-Gdańsk. Prahistoria ziem polskich, t. II.
- Michalak-Ścibior, J. and Taras, H. 1995. Wczesnoneolityczna osada w Sandomierzu-Krukowie, stan. 20. *Sprawozdania Archeologiczne* 47: 69–134.
- Milisauskas, S. 1983. Bandkeramische Obsidianartefakte aus Olszanica. *Archäologisches Korrespondentzblatt* 13: 171–175.
- Milisauskas, S. 1986. *Early Neolithic Settlement and Society at Olszanica.* Ann Arbor. Memoirs of the Museum of Anthropology. University of Michigan 19.
- Pavúk, J. 1969. Chronologie der Želiezovce-Gruppe. Slovenská Archeológia 17(2): 269-367.
- Pelisiak, A. 2014. Steinfunde. In M. Dębiec, *Zwięczyca 3. Eine bandkeramische Siedlung am Wisłok*, 110-135. Rzeszów.
- Przeździecki, M., Szubski M. and Grabarek, A. In print. Między wschodem a zachodem. Inwentarz krzemienny z osady ludności kultury ceramiki wstęgowej rytej na stanowisku Podlesie 6, woj. świętokrzyskie. In *Krzemień jurajski w pradziejach*. Studia nad gospodarką surowcami krzemiennymi w pradziejach 9.
- Přichystal, A. and Škrdla, P. 2014. Kde ležel hlavní zdroj obsidiánu v pravěku střední Evropy? Slovenská Archeológia 62(2): 215–226.
- Ramsey, B. 2017. OxCal v4.3.2. Internet Program.
- Szeliga, M. 2002. Stan badań nad napływem obsydianu na ziemie polskie w starszej i środkowej epoce kamienia (na tle znalezisk środkowoeuropejskich). In J. Gancarski (ed.), *Starsza i środkowa epoka kamienia w Karpatach polskich*, 339–357. Krosno.
- Szeliga, M. 2007. Der Zufluss und die Bedeutung des Karpatenobsidians in der Rohstoffwirtschaft der Postlinearen Donaugemeinschaften auf den polnischen Gebieten. In J. K. Kozłowski and P. Raczky (eds), *The Lengyel, Polgár and related cultures in the Middle/Late Neolithic in Central Europe*, 295–307. Kraków.
- Szeliga, M. 2008. Kontynuacja badań wykopaliskowych na wielokulturowym stanowisku 6 w Tominach, pow. opatowski, w latach 2006–2007. Archeologia Polski Środkowowschodniej 10: 9–27.
- Szeliga, M. 2009. Znaczenie obsydianu karpackiego w gospodarce surowcowej najstarszych społeczności rolniczych na ziemiach polskich. In J. Garncarski (ed.), Surowce naturalne w Karpatach oraz ich wykorzystanie w pradziejach i wczesnym średniowieczu, 287–324. Krosno.
- Szeliga, M. 2017. The First Chronometric Markings of the Late Stage of the LBK in the Northern Foreland of the Sandomierz Upland. *Analecta Archaeologica Ressoviensia* 12: 431–447.
- Wąs, M. 2005. Technologia krzemieniarstwa kultury janisławickiej. Łódź.
- Wilczyński, J. 2010. The Techniques of Obsidian Treatment on the Malice Culture Settlement of Targowisko 11, Lesser Poland. Przegląd Archeologiczny 58: 1–15.
- Wilczyński, J. 2014. Krzemienny oraz obsydianowy inwentarz kultury ceramiki wstęgowej rytej ze stanowiska Brzezie 17, gm. Kłaj. In A. Czekaj-Zastawny, Brzezie 17. Osada kultury ceramiki wstęgowej rytej, 499–546. Kraków. Via Archaeologica. Źródła z badań wykopaliskowych na trasie autostrady A4 w Małopolsce 9.
- Williams-Thorpe, O., Warren, S. E. and Nandris, J. G. 1984. The Distribution and Provenance of Archaeological Obsidian in Central and Eastern Europe. *Journal of Archaeological Science* 11: 183–212.