Geographical ranges of Polish mammals against zoogeographical subdivisions of the Palaearctic

Bożenna GRABIŃSKA

Stanislaw Leszczycki Institute of Geography and Spatial Organization, Polish Academy of Sciences, 00-818 Warszawa, Twarda 51/55, Poland; e-mail: b.grab@twarda.pan.pl

Abstract: The ranges of the 89 mammalian species occurring in Poland have been described. Most of these ranges and majority of the Polish theriofauna species are confined to the Palaearctic Realm. The main aim of this work is a detail division of each Polish mammal's range into zoogeographical units (Regions, Subregions, Provinces and Subprovinces) of the Eastern and Western Palaearctic. Taxonomically, Polish terrestrial mammals belong to 20 families. Some of the species have significantly expanded their geographical ranges, with some currently occurring on all continents. Examples are given in the paper of Polish mammal species that have become extinct over the last 50 years. The numbers of mammalian species in different parts of Palaearctic (faunistic units) are presented in diagrams. The ranges of many species exceed limits of Palaearctic and spread into Paleotropical, Neotropical Realms or the Nearctic part of Holarctic.

Key words: Palaearctic, zoogeographical division, ranges, mammalian species, Poland

INTRODUCTION

The shape and size of the areas occupied by individual species and changes in these parameters are the basis of all biogeographical reasoning. Before any conclusions are drawn, the range of a given species should be described and placed within an accepted system of zoogeographical division. The identification of the geographical range of a taxon is based on possibly complete data regarding sites inhabited by individuals of this species. Three main techniques, namely, the point, line and cartogram technique, aid in the description of a taxon's range and identification of its geographical limits (Tupikova 1969). Ranges obtained using these methods can be seen in many basic publications and atlases. However, to date, no comprehensive maps of ranges have been drawn for all vertebrate species that would reveal both the internal structure of a species' range as well as its general outline. The cartogram grid technique for drawing range maps has become increasingly popular in recent years. The maps may be based on squares, trapezes related to the grid of meridians and parallels, or biogeographical units, with administrative units as the least desirable option. Cartograms combine the benefits of line and point Maps. The biggest advantage to using a cartogram is that it can be digitised by dedicated software, which aids in interpreting the faunal and floral richness of different areas, classifying types of ranges, identifying correlations between plant and animal ranges and the spatial diversification of environmental factors, the ultimate goal being to propose regional divisions relying on floristic and faunistic criteria. Particularly interesting conclusions can be drawn by studying the association of ranges with specific territories around the globe. The end result of such analyses is the most popular and bestgrounded typology of ranges used in animal geography, whereby ranges are grouped together according to the location and course of range boundaries, termed range elements.

The term "element" has been used in biogeographical literature in a number of ways and can refer to at least seven separate categories: 1. direction elements, 2. narrowly defined

geographical elements, 3. altitudinal elements, 4. genetic elements, 5. historical elements, 6. migration elements, and 7. ecological elements (Szafer & Zarzycki 1972, Kornaś & Medwecka-Kornaś 2002). The farthest-reaching conclusions regarding a fauna can be drawn when its components are grouped according to their total ranges, i.e. by identifying geographical elements in a narrow meaning of this term. The analysis of a fauna with respect to the geographical elements that the fauna is made up of is a very important task but at the same time it is difficult since it must be based on previous identification of the total ranges of all species of the fauna.

Geographical elements may be narrowly or broadly defined. A broadly defined element comprises species associated with large biogeographical units whose distinct character and a high degree of independence are obvious, such as the Mediterranean, Irano-Turanian or Euro-Sibero-Boreo-American (= Holarctic) regions. A broadly defined geographical element thus includes species representing various geographical distributions and can be divided into sub-elements and other lower-order units.

The fauna of Polish mammals has not yet been fully described in statistical terms with respect to patterns of geographical distribution. Geographical elements are distinguished by identifying the range of a species or another taxon. The identification of geographical elements may serve to trace range changes within the confines of one geographical element or to class together plants or animals with overlapping ranges.

It should be emphasised at this point that none of the mammal species found in Poland is confined to the territory of Poland. The limits of these ranges are at large distances from our borders in all directions (Gentner et al. 1961).

The main aim of the present work is to describe, in a comprehensive manner, the respective geographical ranges of all mammalian taxa (species) occurring in Poland, thus providing a basis for further zoogeographical analyses.

Another main aim of this paper is to demonstrate that the patterns of distribution of the 89 species of mammals in Poland are not accidental in zoogeographical terms and that there exists a relationship between the ranges of most species and higher-order biogeographical units. The fact that the boundaries of ranges of some species have considerably changed over the last century is also pointed out.

MATERIAL AND METHODS

The initial stage of the analysis consisted in describing the range of each species on the basis of its geographical occurrence. The respective distributions were reconstructed on the basis of literature data and atlases of distribution of mammals (Pucek 1984, Pucek & Raczyński 1983, Mitchell-Jones et al. 1999, Corbet 1978, Corbet & Hill 1991, Gromova & Baranovoi 1981, Görner & Hackethal 1987, Niethammer & Krapp 1986, Syroechkovskii & Rogacheva 1975, and other authors).

The next step was to assign established ranges to accepted units of zoogeographical division of the Palaearctic. The Palaearctic realm is usually divided into two regions, namely, the Western and Eastern Palaearctic. Accordingly, two separate classifications were adopted for the Western and Eastern parts.

The Western Palaearctic comprises the biogeographical provinces of Europe (Udvardy 1969). The original division was arrived at by Walter drawing floristic elements, i.e. groups of species of similar or identical geographical ranges, on a map, while Freitag subsequently modified Walter's elements to account for the distribution of terrestrial vertebrates. The resulting units (provinces) are also known as "geoelements", or groups of geographical elements (Fig. 1). The units of this division are not hierarchical and the areas of some of them are not confined to Europe. This is the case with the Turanian, Iranian, Pontic, Saharo-Sind,

Eastern Boreal or Arctic Provinces, which reach far beyond Europe. The Western Palaearctic itself is a part of a larger unit, the Palaearctic Realm, which includes, among others, the entire territory of Poland.

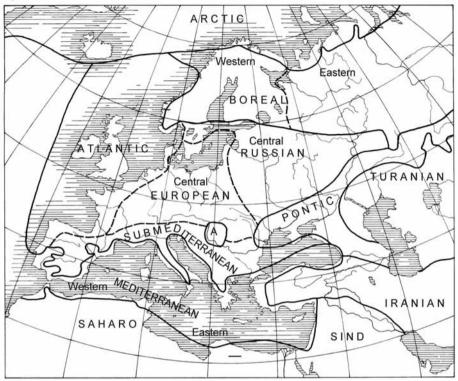


Fig. 1. Biogeographical provinces of Europe (from Freitag, 1962, following Walter 1954 (Western Palearctic); A- Pannonan endemic species.

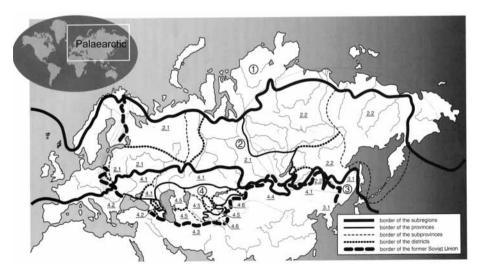


Fig. 2. Herpetogeographical Division of the Eastern Palaearctic (Szczerbak 2003).

Table 1. Subdivisions of the Palaearctic.

Kingdom: Holarctic	Colour	Prevailing plant formations
Realm: Palaearctic		
Region: Western Palaearctic		
Unit I. Europe		
Province: Arctic	,	tundra with a high proportion of mosses and lichens, forest-tundra
Province: Western Boreal		coniferous forests, European and Western-Siberian taiga
Province: Eastern Boreal		European and Western-Siberian taiga, fir and Swiss stone-pine taiga
Province: Atlantic		deciduous forests, scrubs and heaths
Province: Central European Province: Central Russian		summer-green forests, mixed forests, montane vegetation
Province: Central Russian		summer-green and broadleaved-coniferous forests, forest-steppe
Province: Submediterranean		primaeval evergreen forests and transformed forests (chaparral, garique, maquis)
Province: Western Mediterranean		hard-leaved and winter-green laurel forests
Province: Eastern Mediterranean		evergreen bushes and forests
Province: Saharo-Sind		hot deserts and semi-deserts, maquis, winter-green and coniferous forests
Province: Turanian		steppe, deserts and semi-deserts of Middle Asia, Middle Asian montane vegetation
Province: Iranian		deserts and semi-deserts of Western Asia
Province: Pontic		forest-steppe and steppe
Region: Eastern Palaearctic		
Subregion: 1. Arctic		
Subregion: 2. Boreal-European-Siberian		
Province: European-West Siberian		
Subprovince: Central European		summer-green broad-leaved forests
Subprovince: Eastern European		summer-green broad-leaved forests, mixed broad-leaved and coniferous forests, steppe
Subprovince: Western Siberian		taiga, forest-tundra, forest-steppe, steppe
Subprovince: Eastern Siberian		larch taiga, mixed and deciduous forests, Alpine tundra with Swiss stone- pine and rhododendrons
Subprovince: Central Siberian		open and larch taiga
Subregion: 3. Himalayan-Manchurian		open and men angu
Province: Manchurian-Korean		steppe, Far Eastern mixed and broad-leaved forests, East-Siberian taiga, Alpine tundra
Province: Japanese		mixed, broad-leaved and evergreen coniferous forests, steppe
Subregion: 4. Mediterranean-Asian		mixed, broad leaved and evergreen connerous forests, steppe
Province: Steppe		
Subprovince: Danubian		steppe, pseudosteppe
Subprovince: Pontic		Black Sea steppe
Subprovince: Transcarpathian		montane forests, Alpine meadows
Subprovince: Ural-Barabin		forest-steppe and steppe, forests (montane taiga, oak forests)
Subprovince: Mongolian		steppe, semi-deserts, deserts, forest-steppe, forests
Province: Mediterranean		secondary hard-leaved vegetation (maquis)
Subprovince: Eastern Mediterranean		evergreen hard-leaved laurel forests
Subprovince: Western Mediterranean		broad-leaved forests, bushes and heathlands
Subprovince: Caucasian		beech-oak forests, coniferous forest, forest-steppe, steppe, subalpine and alpine vegetation
Province: Macaronesian		laurel-leaved forests, subtropical forests, semi-deserts, alpine vegetation
Province: Irano-Afghan		desert and semi-desert vegetation, upland steppe, winter-green forests
Province: Turanian		steppe, semi-deserts, deserts
Province: Asian Montane		desert and semi-desert, forbs steppe, bushes, dry steppe, forests, taiga, Alpine meadows
Subprovince: Middle Asian		Alpine steppe and semi-deserts, montane forests, steppe
Subprovince: Central Asian		dry steppe, deserts, semi-deserts, alpine deserts
Kingdom: Palaeotropical		ary stoppe, accords, comi accords, aipine accords
Subkingdom: Oriental		
Province: Taiwanian		temperate evergreen forests
Province: Kashmir-Punjab		savana (secondary), scrub and dry bushes, deciduous subtropical forests
Province: Sino-Burman		(shedding leaves in dry season) evergreen moist tropical rainforests, deciduous subtropical forests (shedding leaves in dry season)
Province: Indo-Malayan		moist tropical and monsoon forests, bushes and savanas
Realm: Nearctic		moist tropical and monsoon forests, busiles and savanas
Kingdom: Neotropical		
Kingdom: Neotropical		

The division of the other part – the Eastern Palaearctic – was based on the distribution of reptiles (Szczerbak 2003). It must be noted that some units in this division have also been linked to the Western Palaearctic, so that they are found in both classifications (Figs 1, 2 & Table 1).

The units distinguished in the Eastern Palaearctic are arranged hierarchically.

At the topmost level of this hierarchical classification are four subregions: Arctic, Boreal-European-Siberian, Himalayan-Manchurian and Mediterranean-Asian. 13 provinces are lower-order units, with 15 subprovinces at the lowest level. Essential results are presented in a collective table, where each of the ranges of the 89 species of mammals is described in terms of the biogeographical units adopted for this paper (Table 2).

A colour scheme was used for the purposes of graphic representation of the ranges and their division into units with different colours used for the following provinces of the Western Palaearctic: 1. Arctic, 2. Boreal, 3. Atlantic, 4. Central European and Central Russian, 5. Submediterranean and Mediterranean, 6. Saharo-Sind and the provinces located partly in Asia: Turanian, Iranian and Pontic (Table 1).

The colour scheme for the Eastern palaearctic serves to distinguish the Arctic Subregion, the Provinces and Subprovinces of the Boreal-European-Siberian Subregion, the Provinces of the Himalayan-Manchurian Subregion, and the Provinces and steppe Subprovinces of the Mediterranean-Asian Subregion, which is further divided in the same way to mark the Mediterranean and Macaronesian Provinces. A separate colour is also used for the Asian Provinces and Subprovinces: Irano-Afghan, Turanian, Middle Asian and Central Asian. The Provinces of the Palaeotropical Kingdom, the Nearctic Realm and the Neotropical Kingdom are also marked with separate colours (Table 1).

RESULTS

The geographical ranges of Polish mammals, changes in geographical distribution and causes of these changes

Polish mammals are classified into 6 orders and 20 families (Table 3). The most numerous orders among Polish mammals are rodents (Rodentia), bats (Chiroptera) and carnivores (Carnivora), which total 66 out of the 89 species of Polish mammals, with 22 species of rodents¹, 22 species of bats² and 15 species of predatory mammals. The other 23 species represent the orders of insectivores (Insectivora), hares and rabbits (Lagomorpha) and eventoed ungulates (artiodactylous) (Artiodactyla).

Areas occupied by many mammalian species are subject to constant change, the dynamics of which is associated with both the natural pattern of distribution and the effect of external factors, mostly the impact of man. Range dynamics vary with time. A progressive range increases in area; a regressive range shrinks in time; a disjunctive one breaks up into smaller areas, with the possible development of relic endemics. An initially large continuous range of a species may later give rise to a number of smaller ranges as new species are formed (mutation, isolation); this is how neoendemics develop (Podbielkowski 1991).

The ranges of the species under discussion extend well beyond the area of Poland or Europe. There is only one species endemic to Poland: the Tatra pine vole (*Pitymys tatricus*) is endemic to the Carpathians, occurring at low numbers in the Tatra and Beskida Mts. However, even this range extends a little into the Slovakian Tatras.

¹ The southern birch mouse (*Sicista subtilis*) was not included in the statistical descriptions of contributions of individual species of rodents since this species is not recorded in Poland at present. Its occurrence requires further study.

² The soprano pipistrelle (*Pipistrellus pygmaeus*) was not included in the statistical descriptions of contributions of individual species due to a scarcity of data regarding its occurrence. It probably inhabits large parts of Europe, and particularly river banks and wet and marshy areas (Wołoszyn 2001).

Tab. 2. Zoogeographical classification of Polish mammalian fauna; * – species whose natural ranges have changed the most significantly over the last few centuries (or decades), (1) – western margin of its range in Poland.

Family			Talpidae				Sori	cidae			
Species	EREU	ERCON	TALEU	SOARA	SOCAE	SOMIN			NEANO	CROLE	CRSUA
No	1*	2	3	4	5 ⁽¹⁾	6	7	8	9	10	11
Kingdom: HOLARCTIC											
Realm: Palaearctic											
Region: Western Palaearctic											
Unit: I. Europe											
Province: Arctic				*	*	*		*			
Province: Western Boreal	*		*	*		*		*			
Province: Eastern Boreal			*	*	*	*		*			
Province: Atlantic	*		*	*		*		*	*	*	*
Province: Central European	*	*	*	*	*	*	*	*	*	*	*
Province: Central Russian	*	*	*	*	*	*		*			*
Province: Submediterranean	*	*	*	*		*	*	*	*	*	*
Province: Western Mediterranean	*		*	*		*		*	*	*	*
Province: Eastern Mediterranean		*	*	*		*		*	*	*	*
Province: Saharo-Sind											*
Province: Turanian	*	*		*		*				*	*
Province: Iranian		*								*	*
Province: Pontic	*	*	*	*		*		*	*	*	*
Region: Eastern Palearctic											
Subregion: 1. Arctic				*	*	*		*			
Subregion: 2. Boreal-European-Siberian	*	*	*	*	*	*		*			
Province: European-West Syberian	*	*	*	*	*	*		*		*	*
Subprovince: Central European	*	*	*	*	*	*	*	*	*	*	*
Subprovince: Eastern European	*	*	*	*	*	*		*	*	*	*
Subprovince: Western Siberian	*	*	*	*	*	*		*			*
Subprovince: Eastern Siberian				*	*	*		*			*
Subprovince: Central Siberian				*	*	*		*		*	*
Subregion: 3. Himalayan-Manchurian											
Province: Manchurian-Korean				*	*	*					*
Province: Japanese				*	*	*					*
Subregion: 4. Mediterranean-Asian											
Province: Steppe											
Subprovince: Danubian		*	*	*		*		*	*	*	*
Subprovince: Pontic	*	*	*	*		*		*	*	*	*
Subprovince: Transcarpathian		*	*	*		*		*	*	*	*
Subprovince: Ural-Barabin					*	*		*			*
Subprovince: Mongolian			*		*	*		*			
Province: Mediterranean						*		*	*	*	*
Subprovince: Eastern Mediterranean		*	*	*		*		*	*	*	*
Subprovince: Western Mediterranean	*		*	*		*		*	*	*	*
Subprovince: Caucasian		*	*	*		*		*			*
Province: Macaronesian	*										
Province: Irano-Afghan		*		1		1				*	*
Province: Turanian	*	*		*		*				*	*
Province: Asian Montane											
Subprovine: Middle Asian			1	1		1					1
Subprovince:Central Asian			*		*	*				*	*
Kingdom: PALEOTROPICAL											
Subkingdom:Oriental			1	1		1					1
Province: Taiwanian											*
Province: Kashmir-Punjab			1	1		1					
Province: Sino-Burman											
Province: Indo-Malayan			1	1		1					1
Realm: Nearctic			1	1		1					
Kingdom: NEOTROPICAL											

Tab. 2 (continuation). Zoogeographical classification of Polish mammalian fauna; $^{(2)}$ – northern edge of its range in Poland, $^{(3)}$ – north-eastern periphery of its range in Poland, $^{(4)}$ – northern edge of its range in Poland.

Family	Rhinole	ophidae				Ves	pertilion	iidae			
Species	RHH	RHF	MYM	MBE	MYN	MEM	MYS	MYB	MDS	MDA	VMU
No	12(2)	13	14	15 ⁽³⁾	16	17(4)	18	19	20	21	22
Kingdom: Holarctic											
Realm: Palaearctic											
Region: Western Palaearctic											
Unit: I. Europe											
Province: Arctic											
Province: Western Boreal					*		*	*	*	*	*
Province: Eastern Boreal					*		*	*	*	*	*
Province: Atlantic	*	*	*	*	*	*	*	*	*	*	*
Province: Central European	*	*	*	*	*	*	*	*	*	*	*
Province: Central Russian					*		*	*	*	*	*
Province: Submediterranean	*	*	*	*	*	*	*	*		*	*
Province: Western Mediterranean	*	*	*	*	*	*	*			*	
Province: Eastern Mediterranean	*	*	*	*	*	*	*			*	*
Province: Saharo-Sind	*	*	*		*	*	*			*	
Province: Turanian	*	*			*	*	*			*	*
Province: Iranian	*	*	*	*	*	*	*			*	*
Province: Pontic	*	*	*	*	*	*	*	*	*	*	*
Region: Eastern Palearctic	-										
Subregion: 1. Arctic	-							*	*		*
Subregion: 2. Boreal-European-Siberian	-				*		*	*	*	*	*
Province: European-West Siberian	*		*	*	*	*	*	*	*	*	*
Subprovince: Central European	*	*	*	*	*	*	*	*	*	*	*
Subprovince: Eastern European	•	•	•	•	*	*	*	*	*	*	*
Subprovince: Western Siberian					T		*	*	*	*	*
Subprovince: Eastern Siberian							*	*	*	*	*
Subprovince: Central Siberian Subregion: 3. Himalayan-Manchurian					*		-		*	*	*
Province: Manchurian-Korean		*			·		*	*		*	*
Province: Japanese		*			*		*	*		*	*
Subregion: 4. Mediterranean-Asian											
Province: Steppe											
Subprovince: Danubian	*	*	*	*	*	*	*	*		*	*
Subprovince: Pontic	*	*	*	*	*	*	*	*	*	*	*
Subprovince: Transcarpathian	*	*	*	*	*	*	*	*		*	*
Subprovince: Ural-Barabin		*					*	*			
Subprovince: Mongolian								*			
Province: Mediterranean	*	*	*	*	*	*	*			*	*
Subprovince: Eastern Mediterranean	*	*	*	*	*	*	*			*	*
Subprovince: Western Mediterranean	*	*	*	*	*	*	*			*	
Subprovince: Caucasian	*	*		*	*	*	*				*
Province: Macaronesian			*								
Province: Irano-Afghan	*	*	*	*	*	*	*			*	*
Province:Turanian	*	*			*	*	*			*	*
Province: Asian Montane											
Subprovine: Middle Asian										*	
Subprovince:Central Asian	*	*				*	*	*		*	*
Kingdom: Paleotropical											
Subkingdom:Oriental											
Province: Taiwanian											
Province: Kashmir-Punjab	*	*								*	*
Province: Sino-Burman											
Province: Indo-Malayan											
Realm: Nearctic										1	1

Tab. 2 (continuation). Zoogeographical classification of Polish mammalian fauna.

Family					Ves	pertilion	idae				
Species	ENI	ESE	PIP	PPY	PIN	NLA	NYN	NYL	PAR	PAS	BAR
No	23	24	25	26	27	28	29	30	31	32	33
Kingdom: Holarctic											
Realm: Palaearctic											
Region: Western Palaearctic											
Unit: I. Europe											
Province: Arctic	*										
Province: Western Boreal	*		*		*		*		*		*
Province: Eastern Boreal	*		*		*		*		*		*
Province: Atlantic		*	*		*	*	*	*	*	*	*
Province: Central European	*	*	*		*	*	*	*	*	*	*
Province: Central Russian	*	*	*		*	*	*	*	*	*	*
Province: Submediterranean	*	*	*		*	*	*	*	*	*	*
Province: Western Mediterranean		*	*		*	*	*	*	*	*	*
Province: Eastern Mediterranean		*	*		*	*	*	*	*	*	*
Province: Saharo-Sind		*	*			*	*	*		*	*
Province: Turanian	*	*	*			*	*				
Province: Iranian	*	*	*		*	*	*	*		*	
Province: Pontic		*	*		*	*	*	*	*	*	*
Region: Eastern Palearctic											
Subregion: 1. Arctic	*										
Subregion: 2. Boreal-European-Siberian	*	*			*		*		*		
Province: European-West Siberian	*	*			*		*				
Subprovince: Central European	*	*	*		*	*	*	*	*	*	*
Subprovince: Eastern European	*	*	*		*	*	*	*	*	*	*
Subprovince: Western Siberian	*	*	*		*		*				
Subprovince: Eastern Siberian	*	*							*	*	
Subprovince: Central Siberian	*	*								*	
Subregion: 3. Himalayan-Manchurian		*					*	*	*	*	
Province: Manchurian-Korean	*	*									
Province: Japanese	*						*		*	*	
Subregion: 4. Mediterranean-Asian			*		*	*	*	*	*	*	
Province: Steppe											
Subprovince: Danubian		*	*		*	*	*	*	*	*	*
Subprovince: Pontic		*	*		*	*	*	*	*	*	*
Subprovince: Transcarpathian	*	*	*		*		*	*	*	*	*
Subprovince: Transcarpatinan Subprovince: Ural-Barabin	*	*	*		*						
Subprovince: Mongolian	*	*							*	*	
Province: Mediterranean		*	*		*	*	*	*	*	*	*
Subprovince: Eastern Mediterranean		*	*		*	*	*	*	*	*	*
Subprovince: Western Mediterranean		*	*		*	*	*	*	*	*	*
Subprovince: Caucasian	*	*	*		*	*	*	*	*	*	*
Province: Macaronesian		*						*		*	*
Province: Irano-Afghan	*	*	*		*	*	*	*		*	
Province: Trano-Arghan Province: Turanian	*	*	*			*	*				
Province: Asian Montane	*						*		-		
Subprovine: Middle Asian	*		*								
Subprovince:Central Asian	*	*	*						*	*	
Kingdom: Paleotropical		*	*	-			*				
Subkingdom: Oriental		*	*		 	1			1		
Province: Taiwanian		*			 	1	*		1		
Province: Taiwanian Province: Kashmir-Punjab		*	*			1		*		*	
-		*				-					
Province: Sino-Burman		*			 	1	 		1		
Province: Indo-Malayan		*			 	1	 		1		
Realm: Nearctic						<u> </u>					

Tab. 2 (continuation). Zoogeographical classification of Polish mammalian fauna; * – species whose natural ranges have changed the most significantly over the last few centuries (or decades), (5) – south-western periphery of its range in Poland, (6) – western periphery of its range in Poland.

in Poland, (6) – western periphery of its	range	in Pola	nd.									
Family		Leporida				uridae		Casto- ridae	tidae		ricolidae	
Species	ORCU			SCVUL			MARMO	CAFIB	CRICRI	ONDZI	CLEGL	
No	34*	35*	36 ⁽⁵⁾	37	38*	39* ⁽⁶⁾	40	41*	42	43*	44	
Kingdom: Holarctic												
Realm: Palaearctic												
Region: Western Palaearctic												
Unit: I. Europe												
Province: Arctic			*	*				*		*	*	
Province: Western Boreal	*	*	*	*				*		*	*	
Province: Eastern Boreal		*	*	*				*		*	*	
Province: Atlantic	*	*	*	*				*		*	*	
Province: Central European	*	*	*	*	*	*	*	*	*	*	*	
Province: Central Russian		*	*	*				*	*	*	*	
Province: Submediterranean	*	*		*	*		*	*	*	*	*	
Province: Western Mediterranean	*	*		*							*	
Province: Eastern Mediterranean	*	*		*							*	
Province: Saharo-Sind	*	*										
Province: Turanian		*							*			
Province: Iranian		*			*							
Province: Pontic	*	*		*	*	*			*	*		
Region: Eastern Palearctic												
Subregion: 1. Arctic				*				*		*	*	
Subregion: 2. Boreal-European-Siberian		*	*	*						*	*	
Province: European-West Siberian			*	*				*	*	*	*	
Subprovince: Central European	*	*	*	*	*	*	*	*	*	*	*	
Subprovince: Eastern European	*	*	*	*	*	*	*	*	*	*	*	
Subprovince: Western Siberian		*	*	*				*	*	*	*	
Subprovince: Eastern Siberian			*	*				*	*	*		
Subprovince: Central Siberian			*	*				*	*	*	*	
Subregion: 3. Himalayan-Manchurian		*		*	*							
Province: Manchurian-Korean				*								
Province: Japanese			*	*								
Subregion: 4. Mediterranean-Asian		*		*								
Province: Steppe												
Subprovince: Danubian	*	*		*	*				*	*		
Subprovince: Pontic	*	*		*	*	*			*	*		
Subprovince: Transcarpathian	*	*		*						*	*	
Subprovince: Ural-Barabin		*		*				*	*	*	*	
Subprovince: Mongolian				*	*			*	*		*	
Province: Mediterranean	*	*		*							*	
Subprovince: Eastern Mediterranean	*	*		*							*	
Subprovince: Western Mediterranean	*	*		*							*	
Subprovince: Caucasian		*		*	*							
Province: Macaronesian	*								İ			
Province: Irano-Afghan		*			*				*			
Province:Turanian		*							*			
Province: Asian Montane									*			
Subprovine: Middle Asian		1	*	*								
Subprovince:Central Asian		*	*	*				*	*		*	
Kingdom: Paleotropical												
Subkingdom:Oriental									İ			
Province: Taiwanian												
Province: Kashmir-Punjab		1				1			1			
Province: Sino-Burman		1				1			1			
Province: Indo-Malayan									<u> </u>			
Realm: Nearctic	*	*	*							*		
Kingdom: Neotropical	*	*										

Tab. 2 (continuation). Zoogeographical classification of Polish mammalian fauna; * – species whose natural ranges have changed the most significantly over the last few centuries (or decades).

Family				Arvicoli					Muri	dae	
	ARTER	PITAT				MIAGR	MIARV	MUSMU			MIMIN
No	45	46	47	48	49	50	51	52*	53*	54*	55
Kingdom: Holarctic											
Realm: Palaearctic											
Region: Western Palaearctic											
Unit: I. Europe											
Province: Arctic	*				*	*		*	*		
Province: Western Boreal	*				*	*		*	*	*	*
Province: Eastern Boreal	*				*	*		*	*	*	*
Province: Atlantic	*		*	*	*	*	*	*	*	*	*
Province: Central European	*	*	*	*	*	*	*	*	*	*	*
Province: Central Russian	*		*		*	*	*	*	*	*	*
Province: Submediterranean	*		*	*		*	*	*	*	*	*
Province: Western Mediterranean	*			*		*		*	*	*	
Province: Eastern Mediterranean	*			*				*	*	*	
Province: Saharo-Sind								*	*	*	
Province: Turanian	*					*	*	*	*	*	*
Province: Iranian	*			*				*	*	*	
Province: Pontic	*		*				*	*	*	*	*
Region: Eastern Palearctic											
Subregion: 1. Arctic	*				*	*		*	*		
Subregion: 2. Boreal-European-Siberian	*				*	*		*	*	*	*
Province: European-West Siberian	*				*	*	*	*	*	*	*
Subprovince: Central European	*	*	*	*	*	*	*	*	*	*	*
Subprovince: Eastern European	*		*	*	*	*	*	*	*	*	*
Subprovince: Western Siberian	*				*	*	*	*	*	*	*
Subprovince: Eastern Siberian	*				*	Į		*	*	*	*
Subprovince: Central Siberian	*				*	*		*	*	*	*
Subregion: 3. Himalayan-Manchurian					*	*	*	*	*	*	*
Province: Manchurian-Korean								*	*	*	*
Province: Japanese								*	*	*	*
Subregion: 4. Mediterranean-Asian	*							*	*	*	
Province: Steppe											
Subprovince: Danubian	*		*				*	*	*	*	*
Subprovince: Pontic	*		*				*	*	*	*	*
Subprovince: Transcarpathian	*	*	*	*		*	*	*	*	*	*
Subprovince: Ural-Barabin							*	*	*	*	*
Subprovince: Mongolian	*				*	*	*	*	*	*	
Province: Mediterranean	*			*		*		*	*	*	
Subprovince: Eastern Mediterranean	*			*		_		*	*	*	
Subprovince: Western Mediterranean	*			*		*		*	*	*	
Subprovince: Caucasian	*			*			*	*	*	*	*
Province: Macaronesian											
Province: Irano-Afghan	*		<u> </u>	*		,	,,,	*	*	*	*
Province:Turanian	*					*	*				*
Province: Asian Montane	1							*	*	*	-
Subprovine: Middle Asian	*		1	 	*	*	*	*	*		*
Subprovince:Central Asian	*		1	 	*	*	*	*	*	*	*
Kingdom: Paleotropical						<u> </u>		*	*	*	*
Subkingdom:Oriental						<u> </u>		*	*	*	*
Province: Taiwanian	1	1	1	 	 	 		*	*	*	*
Province: Kashmir-Punjab	-							*	*	*	*
Province: Sino-Burman						<u> </u>		*	*	*	*
Province: Indo-Malayan	-				*			*	*	*	-
Realm: Nearctic Kingdom: Neotropical	-				-			*	*	*	
Kinguom: Neotropical		1	<u> </u>						~		<u> </u>

Tab. 2 (continuation). Zoogeographical classification of Polish mammalian fauna; * - species whose natural ranges have changed the most significantly over the last few centuries (or decades), (7) - north-western border of the range in Poland.

Poland.											
Family			ridae	•		didae			ridae		Ursidae
Species	APAGR	APMIC	APSYL	APFLA	SIBET	SISUB	ELQUE		GLIGL	MUAVI	URSAR
No	56	57	58	59*	60	61	62	63 ⁽⁷⁾	64	65	66
Kingdom: Holarctic											
Realm: Palaearctic											
Region: Western Palaearctic											
Unit: I. Europe											
Province: Arctic			*								*
Province: Western Boreal			*	*	*						*
Province: Eastern Boreal	*			*	*						*
Province: Atlantic			*	*			*		*	*	*
Province: Central European	*	*	*	*	*		*	*	*	*	*
Province: Central Russian	*		*	*	*		*	*	*	*	*
Province: Submediterranean	*	*	*	*			*	*	*	*	*
Province: Western Mediterranean			*	*			*	*	*	*	*
Province: Eastern Mediterranean	*		*	*			*	*	*	*	*
Province: Saharo-Sind			*				*				
Province: Turanian	*		*		*			*			
Province: Iranian			*					*	*		*
Province: Pontic	*	*	*	*							
Region: Eastern Palearctic											
Subregion: 1. Arctic	1		*		 		1	-	1	1	*
Subregion: 2. Boreal-European-Siberian	*		*		*						*
Province: European-West Siberian	*		*	*	*			*			*
Subprovince: Central European	*	*	*	*	*		*	*	*	*	*
Subprovince: Eastern European	*	*	*	*	*		*	*	*	*	*
	*		*	*	*		*	*	*	·	*
Subprovince: Western Siberian	*		*	*	*		*				*
Subprovince: Eastern Siberian	*		*	*	*						*
Subprovince: Central Siberian	*		*	*	Ψ.						*
Subregion: 3. Himalayan-Manchurian	*		~	*							*
Province: Manchurian-Korean	*			•							*
Province: Japanese	•		*					*			
Subregion: 4. Mediterranean-Asian			*					*			*
Province: Steppe											
Subprovince: Danubian	*	*	*	*							
Subprovince: Pontic	*	*	*	*		ļ					
Subprovince: Transcarpathian	*	*	*	*	*	ļ	*	*	*	*	*
Subprovince: Ural-Barabin	*		*		*		*				*
Subprovince: Mongolian	*										*
Province: Mediterranean			*	*			*	*	*	*	*
Subprovince: Eastern Mediterranean	*		*	*			*	*	*	*	*
Subprovince: Western			*	*			*	*	*	*	*
Mediterranean											
Subprovince: Caucasian	*		*	*	*			*	*		*
Province: Macaronesian											
Province: Irano-Afghan			*					*	*		*
Province:Turanian	*		*		*			*			
Province: Asian Montane								*			*
Subprovine: Middle Asian			*		*			*			*
Subprovince:Central Asian	*		*		*			*			*
Kingdom: Paleotropical	*			*							
Subkingdom:Oriental	*										
Province: Taiwanian	*										
Province: Kashmir-Punjab											
Province: Sino-Burman				*							
Province: Indo-Malayan											
Realm: Nearctic											*
Kingdom: Neotropical											
-											

Tab. 2 (continuation). Zoogeographical classification of Polish mammalian fauna; * – species whose natural ranges have changed the most significantly over the last few centuries (or decades).

Family		Canida	e				Mustelio	lae			
Species				MEMEI	LUTLU	MAMAR			MUEV	MUER	MUN
No	67	68	69	70	71	72	73	74*	75	76*	77*
Kingdom: Holarctic	0,		0,	,,,	,,,	,-	,,,	, .	,,,	,,,	
Realm: Palaearctic											
Region: Western Palaearctic											
Unit: I. Europe											
Province: Arctic	*	*			*	*		1		*	*
Province: Western Boreal	*	*		*	*	*		*		*	*
Province: Eastern Boreal	*	*	*	*	*	*		*		*	*
Province: Atlantic	*	*		*	*	*	*	*		*	*
	*	*	*	*	*	*	*	*	*	*	*
Province: Central European	*	*	*	*	*	*		*		*	*
Province: Central Russian	*	*	*	*	*	*	*	*	*	*	*
Province: Submediterranean					*		*		*	*	
Province: Western Mediterranean	*	*		*	*	*	*	*			*
Province: Eastern Mediterranean	*			*		*	*				
Province: Saharo-Sind		*			*			*			*
Province: Turanian	*	*		*			*		*	*	*
Province: Iranian	*			*		*	*				
Province: Pontic	*	*	*	*	*		*	*	*	*	*
Region: Eastern Palearctic											
Subregion: 1. Arctic	*	*			*	*				*	*
Subregion: 2. Boreal-European-Siberian	*	*	*	*	*	*				*	*
Province: European-West Siberian	*	*	*	*	*	*				*	*
Subprovince: Central European	*	*	*	*	*	*	*	*	*	*	*
Subprovince: Eastern European	*	*	*	*	*	*	*	*	*	*	*
Subprovince: Western Siberian	*	*	*	*	*	*				*	*
Subprovince: Eastern Siberian	*	*	*	*	*					*	*
Subprovince: Central Siberian	*	*	*	*	*				*	*	*
Subregion: 3. Himalayan-Manchurian	*	*	*	*	*		*		*	*	
Province: Manchurian-Korean	*	*	*	*						*	*
Province: Japanese	*	*	*	*	*					*	*
Subregion: 4. Mediterranean-Asian	*	*		*		*	*				*
Province: Steppe											
Subprovince: Danubian		*	*	*	*	*	*	*	*	*	*
Subprovince: Pontic	*	*	*	*	*		*	*	*	*	*
Subprovince: Transcarpathian	*	*	*	*	*	*	*	*		*	*
Subprovince: Ural-Barabin	*	*		*	*				*	*	*
Subprovince: Mongolian	*	*		*			*		*		*
Province: Mediterranean	*	*		*	*	*	*	*			*
Subprovince: Eastern Mediterranean	*	*		*	*	*	*	*			*
Subprovince: Eastern Mediterranean Subprovince: Western						1					
Mediterranean	*	*		*	*	*	*	*			*
Subprovince: Caucasian	*	*	*	*	*	*	*			*	*
Province: Macaronesian											*
Province: Macaronesian Province: Irano-Afghan	*			*		*	*			1	
	*	*		*			*		*	*	*
Province: Turanian	*			•			*		7		•
Province: Asian Montane	*				+		*	<u> </u>	*		
Subprovine: Middle Asian	*	*		*		1	*		*	*	*
Subprovince:Central Asian				•	*		•		•	^	^
Kingdom: Paleotropical	*	*						<u> </u>			
Subkingdom:Oriental				*	*			ļ			
Province: Taiwanian											
Province: Kashmir-Punjab	*	*									
Province: Sino-Burman	*	*									
Province: Indo-Malayan					*						
Realm: Nearctic	*	*								*	*
Kingdom: Neotropical	1	1	1		1	1			1		

Tab. 2 (continuation). Zoogeographical classification of Polish mammalian fauna; * – species whose natural ranges have changed the most significantly over the last few centuries (or decades), $^{(8)}$ – northernmost enclave in Poland.

Species MUVIS FELYN	* * * * * * * * * * * * * * * * * * *		* * * * *	* * *	* * *	CERNI 85*	DADA 86*	BISBO 87*	88* ⁽⁸⁾	OVAM 89
Kingdom: Holarctic Realm: Palaearctic Region: Western Palaearctic Unit: J. Europe Province: Western Boreal Province: Western Boreal Province: Geastern Boreal Province: Central European Province: Central European Province: Gentral Russian Province: Western Mediterranean Province: Western Mediterranean Province: Sabaro-Sind Province: Ianian Province: Iranian Province: Iranian Province: Pontic Region: Eastern Palearctic Subregion: J. Arctic Subregion: 2. Boreal-European-Siberian Subprovince: Central European Subprovince: Central European Subprovince: Central European Subprovince: Central European Subprovince: Central Siberian Subprovince: Tenscand Province: Manchurian-Korean Province: Japanese Subprovince: Danubian Subprovince: Transcapathian Subprovince: Mediterranean Subprovince: Mongolian Province: Mediterranean Subprovince: Mediterranean	* * * * * * *	* * *	* * *	* * * *	*	85*	86*	87*	88*(8)	89
Realm: Palaearctic Region: Western Palaearctic Unit: I. Europe Province: Arctic	* * * * * *	*	* *	* *	*					
Region: Western Palaearctic Unit: I. Europe Province: Arctic Province: Western Boreal Province: Eastern Boreal Province: Central European Province: Central European Province: Submediterranean Province: Submediterranean Province: Eastern Mediterranean Province: Eastern Mediterranean Province: Turanian Province: Turanian Province: Pontic Region: Eastern Palearctic Subregion: 1. Arctic Subregion: 2. Boreal-European-Siberian Province: European-West Siberian Subprovince: Eastern European Subprovince: Eastern Siberian Subprovince: Eastern Siberian Subprovince: Central Siberian Subprovince: Central Siberian Subprovince: Animalayan-Manchurian Province: Manchurian-Korean Province: Japanese Subregion: 4. Mediterranean-Asian Province: Danubian Subprovince: Transcarpathian Subprovince: Transcarpathian Subprovince: Transcarpathian Subprovince: Western Mediterranean Subprovince: Mediterranean	* * * * * *	*	* *	* *	*					
Unit: I. Europe Province: Arctic Province: Western Boreal Province: Gestern Boreal Province: Central European Province: Central European Province: Central Russian Province: Submediterranean Province: Western Mediterranean Province: Saharo-Sind Province: Taranian Province: Iranian Province: Pontic Region: Eastern Palearctic Subregion: 1. Arctic Subregion: 2. Boreal-European-Siberian Subprovince: Eastern European Subprovince: Gestern European Subprovince: Central European Subprovince: Central Siberian Subprovince: Central Siberian Province: Manchurian-Korean Province: Manchurian-Korean Province: Manchurian-Korean Province: Steppe Subprovince: Danubian Subprovince: Transcarpathian Subprovince: Transcarpathian Subprovince: Central Siberian Subprovince: Danubian Subprovince: Danubian Subprovince: Danubian Subprovince: Transcarpathian Subprovince: Transcarpathian Subprovince: Western Mediterranean Subprovince: Mediterranean Subprovince: Mediterranean Subprovince: Sastern Mediterranean Subprovince: Mediterranean Subprovince: Mediterranean Subprovince: Mediterranean Subprovince: Mediterranean Subprovince: Mediterranean Subprovince: Mediterranean Subprovince: Mediterranean Subprovince: Mediterranean Subprovince: Mediterranean Subprovince: Mediterranean Subprovince: Mediterranean Subprovince: Mediterranean Subprovince: Mediterranean Subprovince: Mediterranean Subprovince: Mediterranean Subprovince: Mediterranean Subprovince: Mediterranean Subprovince: Mediterranean Subprovince: Mediterranean	* * * * * *	*	* *	* *	*					
Province: Arctic Province: Western Boreal Province: Western Boreal Province: Eastern Boreal Province: Central European Province: Central European Province: Central Russian Province: Submediterranean Province: Western Mediterranean Province: Eastern Mediterranean Province: Saharo-Sind Province: Iranian Province: Iranian Province: Iranian Province: Pontic Region: Eastern Palearctic Subregion: 1. Arctic Subregion: 2. Boreal-European-Siberian Province: European-West Siberian Subprovince: Central European Subprovince: Western Siberian Subprovince: Eastern European Subprovince: Central Siberian Subregion: 3. Himalayan-Manchurian Province: Manchurian-Korean Province: Japanese Subprovince: Danubian Subprovince: Danubian Subprovince: Transcarpathian Subprovince: Transcarpathian Subprovince: Mediterranean Subprovince: Rastern Mediterranean Subprovince: Central Siberian Subprovince: Steppe Subprovince: Danubian Subprovince: Danubian Subprovince: Danubian Subprovince: Western Mediterranean Subprovince: Western Mediterranean Subprovince: Western Mediterranean Subprovince: Mediterranean Subprovince: Mediterranean Subprovince: Mediterranean Subprovince: Mediterranean Subprovince: Mediterranean Subprovince: Mestern Mediterranean	* * * * * *	*	* *	* *	*			I		
Province: Western Boreal Province: Eastern Boreal Province: Central European Province: Central European Province: Submediterranean Province: Submediterranean Province: Submediterranean Province: Saharo-Sind Province: Turanian Province: Turanian Province: Pontic Region: Eastern Palearctic Subregion: 1. Arctic Subregion: 2. Boreal-European-Siberian Province: Central European Subprovince: Central European Subprovince: Eastern European Subprovince: Eastern Siberian Subprovince: Eastern Siberian Subprovince: Central Siberian Subprovince: Hanalyan-Manchurian Province: Manchurian-Korean Province: Steppe Subprovince: Danubian Subprovince: Danubian Subprovince: Transcarpathian Subprovince: Transcarpathian Subprovince: Danubian Subprovince: Western Mediterranean Subprovince: Mediterranean Subprovince: Mediterranean Subprovince: Western Mediterranean Subprovince: Mediterranean	* * * * * *	*	* *	* *	*					
Province: Eastern Boreal Province: Central European Province: Central European Province: Central Russian Province: Submediterranean Province: Western Mediterranean Province: Saharo-Sind Province: Turanian Province: Iranian Province: Iranian Province: Pontic Region: Eastern Palearctic Subregion: 1. Arctic Subregion: 2. Boreal-European-Siberian Subprovince: Central European Subprovince: Bastern Siberian Subprovince: Gentral European Subprovince: Gentral European Subprovince: Gentral Siberian Subprovince: Central Siberian Subregion: 3. Himalayan-Manchurian Province: Manchurian-Korean Province: Japanese Subregion: 4. Mediterranean-Asian Province: Steppe Subprovince: Danubian Subprovince: Ontal Subprovince: Pontic Subprovince: Steppe Subprovince: Ontal Siberian Subprovince: Steppe Subprovince: Manchurian-Korean Province: Manchurian-Korean Province: Steppe Subprovince: Ontal Siberian Subprovince: Ontal Siberian Subprovince: Steppe Subprovince: Mediterranean-Asian Province: Mediterranean Subprovince: Ontal Siberian Subprovince: Ontal Siberian Subprovince: Ontal Siberian Province: Steppe Subprovince: Mediterranean Subprovince: Ontal Siberian	* * * * * *	*	*	*			I			
Province: Eastern Boreal Province: Atlantic Province: Central European Province: Central Russian Province: Submediterranean Province: Western Mediterranean Province: Saharo-Sind Province: Saharo-Sind Province: Turanian Province: Iranian Province: Pontic Region: Eastern Palearctic Subregion: 1. Arctic Subregion: 2. Boreal-European-Siberian Province: Central European Subprovince: Central European Subprovince: Eastern Siberian Subprovince: Gentral Siberian Subprovince: Manchurian-Korean Province: Manchurian-Korean Province: Steppe Subprovince: Danubian Subprovince: Danubian Subprovince: Danubian Subprovince: Danubian Subprovince: Transcarpathian Subprovince: Western Mediterranean Subprovince: Mediterranean Subprovince: Western Mediterranean Subprovince: Western Mediterranean Subprovince: Mediterranean	* * * * * *	*	*	*	*					
Province: Atlantic Province: Central European Province: Central Russian Province: Submediterranean Province: Western Mediterranean Province: Eastern Mediterranean Province: Saharo-Sind Province: Turanian Province: Iranian Province: Pontic Region: Eastern Palearctic Subregion: 1. Arctic Subregion: 2. Boreal-European-Siberian Province: European-West Siberian Subprovince: Central European Subprovince: Bastern Siberian Subprovince: Eastern Siberian Subprovince: Gentral Siberian Subprovince: Handlayan-Manchurian Province: Manchurian-Korean Province: Steppe Subprovince: Danubian Subprovince: Danubian Subprovince: Transcarpathian Subprovince: Transcarpathian Subprovince: Western Mediterranean Subprovince: Mediterranean Subprovince: Mediterranean Subprovince: Western Mediterranean Subprovince: Mediterranean	* * * * * *	*								
Province: Central European Province: Central Russian Province: Submediterranean Province: Western Mediterranean Province: Saharo-Sind Province: Saharo-Sind Province: Turanian Province: Turanian Province: Pontic Region: Eastern Palearctic Subregion: 1. Arctic Subregion: 2. Boreal-European-Siberian Province: Central European Subprovince: Gentral European Subprovince: Western Siberian Subprovince: Eastern Siberian Subprovince: Central Siberian Subprovince: Central Siberian Subregion: 3. Himalayan-Manchurian Province: Manchurian-Korean Province: Japanese Subregion: 4. Mediterranean-Asian Province: Danubian Subprovince: Ontice Subprovince: Danubian Subprovince: Transcarpathian Subprovince: Ural-Barabin Subprovince: Western Mediterranean Subprovince: Gaucasian Province: Irano-Afghan Province: Asian Montane Subprovince: Aisian Montane Subprovince: Middle Asian Subprovince: Middle Asian Subprovince: Middle Asian Subprovince: Central Asian	* * * *	*		_	*	*	*			*
Province: Central Russian Province: Submediterranean Province: Western Mediterranean Province: Eastern Mediterranean Province: Saharo-Sind Province: Turanian Province: Iranian Province: Iranian Province: Pontic Region: Eastern Palearctic Subregion: 1. Arctic Subregion: 2. Boreal-European-Siberian Province: European-West Siberian Subprovince: Central European Subprovince: Eastern European Subprovince: Eastern Siberian Subprovince: Eastern Siberian Subprovince: Central Siberian Subprovince: Central Siberian Subprovince: Aughorian Subregion: 3. Himalayan-Manchurian Province: Manchurian-Korean Province: Japanese Subregion: 4. Mediterranean-Asian Province: Steppe Subprovince: Danubian Subprovince: Onnubian Subprovince: Transcarpathian Subprovince: Ural-Barabin Subprovince: Ural-Barabin Subprovince: Western Mediterranean Subprovince: Gaucasian Province: Irano-Afghan Province: Irano-Afghan Province: Asian Montane Subprovince: Middle Asian Subprovince: Middle Asian Subprovince: Central Asian	* *	*	*	*	*	*	*	*	*	*
Province: Submediterranean Province: Western Mediterranean Province: Eastern Mediterranean Province: Eastern Mediterranean Province: Turanian Province: Iranian Province: Iranian Province: Pontic Region: Eastern Palearctic Subregion: 2. Boreal-European-Siberian Province: European-West Siberian Subprovince: Eastern European Subprovince: Eastern European Subprovince: Eastern Siberian Subprovince: Central Siberian Subprovince: Central Siberian Subprovince: Astern Siberian Subprovince: Eastern Siberian Subprovince: Central Siberian Subprovince: Central Siberian Subprovince: Central Siberian Subprovince: Aumananananananananananananananananananan	*			*	*	*				
Province: Western Mediterranean Province: Eastern Mediterranean Province: Saharo-Sind Province: Turanian Province: Turanian Province: Pontic Region: Eastern Palearctic Subregion: 1. Arctic Subregion: 2. Boreal-European-Siberian Province: European-West Siberian Subprovince: Central European Subprovince: Eastern European Subprovince: Eastern Siberian Subprovince: Central Siberian Subprovince: Central Siberian Subprovince: Central Siberian Subprovince: Manchurian-Korean Province: Manchurian-Korean Province: Manchurian-Korean Province: Steppe Subprovince: Danubian Subprovince: Danubian Subprovince: Ural-Barabin Subprovince: Wastern Mediterranean Subprovince: Western Mediterranean Subprovince: Manchurian-Korean Province: Steppe Subprovince: Danubian Subprovince: Central Siberian Subprovince: Central Siberian Province: Mediterranean Subprovince: Mediterranean Subprovince: Caucasian Province: Mediterranean Subprovince: Western Mediterranean Subprovince: Caucasian Province: Meacaronesian Province: Irano-Afghan Province: Asian Montane Subprovince: Asian Montane Subprovince: Middle Asian Subprovince: Central Asian	*	*		*	*	*	*		*	*
Province: Eastern Mediterranean Province: Saharo-Sind Province: Turanian Province: Turanian Province: Pontic Region: Eastern Palearctic Subregion: 1. Arctic Subregion: 2. Boreal-European-Siberian Province: European-West Siberian Subprovince: Central European Subprovince: Eastern European Subprovince: Eastern Siberian Subprovince: Central Siberian Subprovince: Central Siberian Subprovince: Astern Siberian Subregion: 3. Himalayan-Manchurian Province: Japanese Subregion: 4. Mediterranean-Asian Province: Steppe Subprovince: Danubian Subprovince: Danubian Subprovince: Ural-Barabin Subprovince: Ural-Barabin Subprovince: Mediterranean				*	*	*	*			*
Province: Saharo-Sind Province: Turanian Province: Iranian Province: Pontic Region: Eastern Palearctic Subregion: 1. Arctic Subregion: 2. Boreal-European-Siberian Province: European-West Siberian Subprovince: Central European Subprovince: Eastern European Subprovince: Eastern Siberian Subprovince: Gentral Siberian Subprovince: Central Siberian Subprovince: Astern Siberian Subregion: 3. Himalayan-Manchurian Province: Manchurian-Korean Province: Japanese Subregion: 4. Mediterranean-Asian Province: Steppe Subprovince: Danubian Subprovince: Danubian Subprovince: Transcarpathian Subprovince: Ural-Barabin Subprovince: Mediterranean Subprovince: Mediterranean Subprovince: Mediterranean Subprovince: Western Mediterranean Subprovince: Western Mediterranean Subprovince: Manchurian Province: Mediterranean Subprovince: Iranscarpathian Subprovince: Mongolian Province: Mediterranean Subprovince: Teastern Mediterranean Subprovince: Gaucasian Province: Meacaronesian Province: Irano-Afghan Province: Turanian Province: Asian Montane Subprovince: Middle Asian Subprovince: Central Asian		*		*	*		*			*
Province: Turanian Province: Iranian Province: Iranian Province: Pontic Region: Eastern Palearctic Subregion: 1. Arctic Subregion: 2. Boreal-European-Siberian Province: European-West Siberian Subprovince: Central European Subprovince: Gestern European Subprovince: Eastern European Subprovince: Western Siberian Subprovince: Central Siberian Subprovince: Central Siberian Subregion: 3. Himalayan-Manchurian Province: Japanese Subregion: 4. Mediterranean-Asian Province: Steppe Subprovince: Danubian Subprovince: Danubian Subprovince: Transcarpathian Subprovince: Ural-Barabin Subprovince: Mongolian Province: Mediterranean Subprovince: Western Mediterranean Subprovince: Western Mediterranean Subprovince: Meastern Mediterranean Subprovince: Macaronesian Province: Macaronesian Province: Irano-Afghan Province: Asian Montane Subprovince: Middle Asian Subprovince: Central Asian	*	*		*	*		*			
Province: Iranian Province: Pontic Region: Eastern Palearctic Subregion: 1. Arctic Subregion: 2. Boreal-European-Siberian Province: European-West Siberian Subprovince: Central European Subprovince: Eastern European Subprovince: Western Siberian Subprovince: Eastern Siberian Subprovince: Eastern Siberian Subprovince: Central Siberian Subprovince: Handlayan-Manchurian Province: Manchurian-Korean Province: Japanese Subregion: 4. Mediterranean-Asian Province: Steppe Subprovince: Danubian Subprovince: Pontic Subprovince: Transcarpathian Subprovince: Ural-Barabin Subprovince: Western Mediterranean Subprovince: Western Mediterranean Subprovince: Western Mediterranean Subprovince: Western Mediterranean Province: Mearanoesian Province: Irano-Afghan Province: Irano-Afghan Province: Asian Montane Subprovince: Middle Asian Subprovince: Middle Asian Subprovince: Central Asian	*	*			*					*
Province: Pontic Region: Eastern Palearctic Subregion: 1. Arctic Subregion: 2. Boreal-European-Siberian Province: European-West Siberian Subprovince: Central European Subprovince: Eastern European Subprovince: Eastern Siberian Subprovince: Eastern Siberian Subprovince: Central Siberian Subprovince: Central Siberian Subregion: 3. Himalayan-Manchurian Province: Manchurian-Korean Province: Japanese Subregion: 4. Mediterranean-Asian Province: Steppe Subprovince: Danubian Subprovince: Pontic Subprovince: Transcarpathian Subprovince: Ural-Barabin Subprovince: Mediterranean Subprovince: Western Mediterranean Subprovince: Western Mediterranean Subprovince: Mearanoesian Province: Macaronesian Province: Mearanoesian Province: Mearanoesian Province: Irano-Afghan Province: Caucasian Montane Subprovince: Middle Asian Subprovince: Central Asian		*		*	*		*		1	*
Region: Eastern Palearctic Subregion: 1. Arctic Subregion: 2. Boreal-European-Siberian Province: European-West Siberian Subprovince: Central European Subprovince: Eastern European Subprovince: Eastern Siberian Subprovince: Eastern Siberian Subprovince: Central Siberian Subprovince: Central Siberian Subprovince: Central Siberian Subregion: 3. Himalayan-Manchurian Province: Manchurian-Korean Province: Japanese Subregion: 4. Mediterranean-Asian Province: Steppe Subprovince: Danubian Subprovince: Pontic Subprovince: Transcarpathian Subprovince: Ural-Barabin Subprovince: Mediterranean Subprovince: Western Mediterranean Subprovince: Western Mediterranean Subprovince: Mediterranean Province: Mearanoesian Province: Irano-Afghan Province: Turanian Province: Asian Montane Subprovince: Middle Asian Subprovince: Central Asian		*			*					
Subregion: 1. Arctic Subregion: 2. Boreal-European-Siberian Province: European-West Siberian Subprovince: Central European Subprovince: Eastern European Subprovince: Eastern Siberian Subprovince: Eastern Siberian Subprovince: Central Siberian Subprovince: Central Siberian Subregion: 3. Himalayan-Manchurian Province: Manchurian-Korean Province: Japanese Subregion: 4. Mediterranean-Asian Province: Steppe Subprovince: Danubian Subprovince: Pontic Subprovince: Transcarpathian Subprovince: Ural-Barabin Subprovince: Western Mediterranean Subprovince: Western Mediterranean Subprovince: Caucasian Province: Mearanoesian Province: Irano-Afghan Province: Irano-Afghan Province: Asian Montane Subprovince: Middle Asian Subprovince: Middle Asian Subprovince: Middle Asian		T			-				-	-
Subregion: 2. Boreal-European-Siberian Province: European-West Siberian Subprovince: Central European Subprovince: Eastern European Subprovince: Western Siberian Subprovince: Eastern Siberian Subprovince: Central Siberian Subprovince: Central Siberian Subregion: 3. Himalayan-Manchurian Province: Manchurian-Korean Province: Japanese Subregion: 4. Mediterranean-Asian Province: Steppe Subprovince: Danubian Subprovince: Danubian Subprovince: Transcarpathian Subprovince: Ural-Barabin Subprovince: Mongolian Province: Mediterranean Subprovince: Eastern Mediterranean Subprovince: Western Mediterranean Subprovince: Caucasian Province: Macaronesian Province: Irano-Afghan Province: Irano-Afghan Province: Asian Montane Subprovince: Middle Asian Subprovince: Middle Asian		-	*	*	*				-	-
Province: European-West Siberian Subprovince: Central European Subprovince: Eastern European Subprovince: Western Siberian Subprovince: Gentral Siberian Subprovince: Central Siberian Subregion: 3. Himalayan-Manchurian Province: Manchurian-Korean Province: Japanese Subregion: 4. Mediterranean-Asian Province: Steppe Subprovince: Danubian Subprovince: Ontic Subprovince: Transcarpathian Subprovince: Ural-Barabin Subprovince: Mediterranean Subprovince: Mediterranean Subprovince: Mediterranean Subprovince: Mongolian Province: Mediterranean Subprovince: Western Mediterranean Subprovince: Caucasian Province: Macaronesian Province: Irano-Afghan Province: Irano-Afghan Province: Asian Montane Subprovince: Middle Asian Subprovince: Middle Asian			*	*	*		1			1
Subprovince: Central European Subprovince: Eastern European Subprovince: Western Siberian Subprovince: Eastern Siberian Subprovince: Central Siberian Subregion: 3. Himalayan-Manchurian Province: Manchurian-Korean Province: Japanese Subregion: 4. Mediterranean-Asian Province: Steppe Subprovince: Danubian Subprovince: Pontic Subprovince: Transcarpathian Subprovince: Wral-Barabin Subprovince: Mongolian Province: Mediterranean Subprovince: Western Mediterranean Subprovince: Western Mediterranean Subprovince: Caucasian Province: Macaronesian Province: Irano-Afghan Province: Asian Montane Subprovince: Asian Montane Subprovince: Middle Asian Subprovince: Central Asian				*	*					1
Subprovince: Eastern European Subprovince: Western Siberian Subprovince: Western Siberian Subprovince: Central Siberian Subregion: 3. Himalayan-Manchurian Province: Manchurian-Korean Province: Japanese Subregion: 4. Mediterranean-Asian Province: Steppe Subprovince: Danubian Subprovince: Pontic Subprovince: Transcarpathian Subprovince: Hongolian Subprovince: Mongolian Province: Mediterranean Subprovince: Western Mediterranean Subprovince: Western Mediterranean Province: Mearanoan Subprovince: Transcarpathian Subprovince: Wastern Mediterranean Subprovince: Western Mediterranean Subprovince: Macaronesian Province: Macaronesian Province: Irano-Afghan Province: Turanian Province: Asian Montane Subprovince: Middle Asian Subprovince: Central Asian		*	*			*				
Subprovince: Eastern Siberian Subprovince: Central Siberian Subregion: 3. Himalayan-Manchurian Province: Manchurian-Korean Province: Japanese Subregion: 4. Mediterranean-Asian Province: Steppe Subprovince: Danubian Subprovince: Pontic Subprovince: Transcarpathian Subprovince: Mediterranean Subprovince: Mediterranean Subprovince: Western Mediterranean Subprovince: Caucasian Province: Meaaronesian Province: Macaronesian Province: Macaronesian Province: Irano-Afghan Province: Irano-Afghan Province: Asian Montane Subprovince: Middle Asian Subprovince: Central Asian	*	*	*	*	*	*	*	*	*	*
Subprovince: Eastern Siberian Subregion: 3. Himalayan-Manchurian Province: Manchurian-Korean Province: Japanese Subregion: 4. Mediterranean-Asian Province: Steppe Subprovince: Danubian Subprovince: Pontic Subprovince: Transcarpathian Subprovince: Western Mediterranean Subprovince: Western Mediterranean Subprovince: Caucasian Province: Meaaronesian Province: Macaronesian Province: Macaronesian Province: Irano-Afghan Province: Asian Montane Subprovince: Middle Asian Subprovince: Middle Asian Subprovince: Middle Asian	*	*	*	*	*	*	*	*	*	*
Subprovince: Central Siberian Subregion: 3. Himalayan-Manchurian Province: Manchurian-Korean Province: Japanese Subregion: 4. Mediterranean-Asian Province: Steppe Subprovince: Danubian Subprovince: Pontic Subprovince: Transcarpathian Subprovince: Western Mediterranean Subprovince: Western Mediterranean Subprovince: Caucasian Province: Meacaronesian Province: Macaronesian Province: Turan-Afghan Province: Turanian Province: Asian Montane Subprovince: Middle Asian Subprovince: Middle Asian Subprovince: Middle Asian		*	*	*	*	*				<u> </u>
Subregion: 3. Himalayan-Manchurian Province: Manchurian-Korean Province: Japanese Subregion: 4. Mediterranean-Asian Province: Steppe Subprovince: Danubian Subprovince: Pontic Subprovince: Transcarpathian Subprovince: Ural-Barabin Subprovince: Mongolian Province: Mediterranean Subprovince: Eastern Mediterranean Subprovince: Caucasian Province: Meacaronesian Province: Macaronesian Province: Irano-Afghan Province: Turanian Province: Asian Montane Subprovince: Middle Asian Subprovince: Middle Asian		*	*	*	*	*				<u> </u>
Province: Manchurian-Korean Province: Japanese Subregion: 4. Mediterranean-Asian Province: Steppe Subprovince: Danubian Subprovince: Pontic Subprovince: Transcarpathian Subprovince: Ural-Barabin Subprovince: Mongolian Province: Mediterranean Subprovince: Eastern Mediterranean Subprovince: Western Mediterranean Province: Meaaronesian Province: Macaronesian Province: Macaronesian Province: Irano-Afghan Province: Turanian Province: Asian Montane Subprovince: Middle Asian Subprovince: Central Asian		*	*	*	*	*				
Province: Japanese Subregion: 4. Mediterranean-Asian Province: Steppe Subprovince: Danubian Subprovince: Pontic Subprovince: Transcarpathian Subprovince: Mongolian Province: Mediterranean Subprovince: Eastern Mediterranean Subprovince: Western Mediterranean Subprovince: Caucasian Province: Macaronesian Province: Irano-Afghan Province: Turanian Province: Asian Montane Subprovince: Middle Asian Subprovince: Central Asian	*		*	*	*	*				*
Subregion: 4. Mediterranean-Asian Province: Steppe Subprovince: Danubian Subprovince: Pontic Subprovince: Pontic Subprovince: Transcarpathian Subprovince: Mongolian Province: Mediterranean Subprovince: Eastern Mediterranean Subprovince: Western Mediterranean Subprovince: Caucasian Province: Macaronesian Province: Irano-Afghan Province: Turanian Province: Asian Montane Subprovince: Middle Asian Subprovince: Middle Asian Subprovince: Central Asian				*		*				
Province: Steppe Subprovince: Danubian Subprovince: Pontic Subprovince: Transcarpathian Subprovince: Ural-Barabin Subprovince: Mongolian Province: Mediterranean Subprovince: Eastern Mediterranean Subprovince: Western Mediterranean Subprovince: Caucasian Province: Macaronesian Province: Irano-Afghan Province: Turanian Province: Asian Montane Subprovince: Middle Asian Subprovince: Central Asian		*				*				
Subprovince: Danubian Subprovince: Pontic Subprovince: Transcarpathian Subprovince: Ural-Barabin Subprovince: Mongolian Province: Mediterranean Subprovince: Eastern Mediterranean Subprovince: Western Mediterranean Subprovince: Caucasian Province: Macaronesian Province: Irano-Afghan Province: Turanian Province: Asian Montane Subprovince: Middle Asian Subprovince: Central Asian	*			*	*		*			*
Subprovince: Pontic Subprovince: Transcarpathian Subprovince: Ural-Barabin Subprovince: Mongolian Province: Mediterranean Subprovince: Eastern Mediterranean Subprovince: Western Mediterranean Subprovince: Caucasian Province: Macaronesian Province: Irano-Afghan Province: Turanian Province: Asian Montane Subprovince: Middle Asian Subprovince: Central Asian										
Subprovince: Transcarpathian Subprovince: Ural-Barabin Subprovince: Mongolian Province: Mediterranean Subprovince: Eastern Mediterranean Subprovince: Western Mediterranean Subprovince: Caucasian Province: Macaronesian Province: Irano-Afghan Province: Turanian Province: Asian Montane Subprovince: Middle Asian Subprovince: Central Asian		*					*			
Subprovince: Ural-Barabin Subprovince: Mongolian Province: Mediterranean Subprovince: Eastern Mediterranean Subprovince: Western Mediterranean Subprovince: Caucasian Province: Macaronesian Province: Irano-Afghan Province: Turanian Province: Asian Montane Subprovince: Middle Asian Subprovince: Central Asian		*			*					
Subprovince: Mongolian Province: Mediterranean Subprovince: Eastern Mediterranean Subprovince: Western Mediterranean Subprovince: Caucasian Province: Macaronesian Province: Irano-Afghan Province: Turanian Province: Asian Montane Subprovince: Middle Asian Subprovince: Central Asian	*	*		*	*		*		*	*
Province: Mediterranean Subprovince: Eastern Mediterranean Subprovince: Western Mediterranean Subprovince: Caucasian Province: Macaronesian Province: Irano-Afghan Province: Turanian Province: Asian Montane Subprovince: Middle Asian Subprovince: Central Asian		*	*	*	*					
Subprovince: Eastern Mediterranean Subprovince: Western Mediterranean Subprovince: Caucasian Province: Macaronesian Province: Irano-Afghan Province: Turanian Province: Asian Montane Subprovince: Middle Asian Subprovince: Central Asian	*	*	*	*						*
Subprovince: Western Mediterranean Subprovince: Western Mediterranean Subprovince: Caucasian Province: Macaronesian Province: Irano-Afghan Province: Turanian Province: Asian Montane Subprovince: Middle Asian Subprovince: Central Asian	*	*		*	*		*			*
Subprovince: Western Mediterranean Subprovince: Caucasian Province: Macaronesian Province: Irano-Afghan Province: Turanian Province: Asian Montane Subprovince: Middle Asian Subprovince: Central Asian **	*	*		*	*		*			*
Subprovince: Caucasian Province: Macaronesian Province: Irano-Afghan Province: Turanian Province: Asian Montane Subprovine: Middle Asian Subprovince: Central Asian *	*	*		*	*	*	*			*
Province: Macaronesian Province: Irano-Afghan Province: Turanian Province: Asian Montane Subprovine: Middle Asian Subprovince: Central Asian *	*	*		*	*	*		*	*	*
Province: Irano-Afghan * Province: Turanian * Province: Asian Montane Subprovine: Middle Asian Subprovince: Central Asian *										*
Province:Turanian * Province: Asian Montane Subprovine: Middle Asian * Subprovince:Central Asian *	*	*		*	*		*			*
Province: Asian Montane Subprovine: Middle Asian Subprovince: Central Asian **		*			*					*
Subprovine: Middle Asian * Subprovince: Central Asian *				*	*				*	*
Subprovince:Central Asian * *				*	*		1		*	*
Subprovince: Central Asian	*		*	*	*					*
ranguom, i aicotropicai	*	*					†		<u> </u>	
Subkingdom:Oriental	*	*			*	*			<u> </u>	*
Province: Taiwanian						*			<u> </u>	
Province: Talwaman Province: Kashmir-Punjab	*	*			*				1	*
Province: Kasnmir-Punjab Province: Sino-Burman	*	*			*		1		1	*
Province: Sino-Burman Province: Indo-Malayan	*	*			*	*			1	
	*		*	*	*	*	*		-	*
Realm: Nearctic Kingdom: Neotropical	*	*	~	*	*	~	*		-	*

Table 2 (explanations). Acronyms of Polish mammal species used in the Table:

, , , , , , , , , , , , , , , , , , , ,	•		
Family: Erinaceidae		Family: Muridae	
1. Western hedgehog (Erinaceus europaeus)	EREU	52. Eastern house mouse (Mus musculus) MUSM	MU
Eastern hedgehog (Erinaceus concolor)	ERCON	53. Brown rat (Rattus norvegicus) RATI	NO
Family: Talpidae		54. Black rat (Rattus rattus) RAR	ΑT
3. Common mole (Talpa europaea)	TALEU	55. Harvest mouse (<i>Micromys minutus</i>) MIM	1IN
Family: Soricidae		56. Striped field mouse (Apodemus agrarius) APA	
4. Common shrew (Sorex araneus)	SOARA	57. Pygmy field mouse (<i>Apodemus microps</i>) APM	
Masked shrew (Sorex caecutiens)	SOCAE	58. Wood mouse (<i>Apodemus sylvaticus</i>) APS	
6. Pygmy shrew (<i>Sorex minutus</i>)	SOMIN	59. Yellow-necked mouse (Apodemus flavicollis) APF	LA
7. Alpine shrew (<i>Sorex alpinus</i>)	SOALP	Family: Zapodidae	
8. Water shrew (Neomys fodiens)	NEFOD	60. Northern birch mouse (<i>Sicista betulina</i>) SIB	
9. Miller's water shrew (Neomys anomalus)	NEANO	61. Southern birch mouse (Sicista subtilis) SIS	UB
10. White-toothed shrew (<i>Crocidura leucodon</i>)	CROLE	Family: Gliridae	
11. Lesser shrew (Crocidura suaveolens)	CRSUA	62. Garden dormouse (Eliomys quercinus) ELQ	
Family: Rhinolophidae		63. Forest dormouse (<i>Dryomys nitedula</i>) DRN	
12. Lesser horseshoe bat (Rhinolphus hipposidero		64. Edible dormouse (<i>Glis glis</i>) GLIC	
13. Greater horseshoe bat (<i>Rhinolophus ferrumequ</i>	uinum) RHF	65. Common dormouse (<i>Muscardinus avellanarius</i>) MUA	VE
Family: Vespertilionidae	MSZM	Family: Ursidae	A D
14. Greatr mouse-eared bat (Myotis myotis)	MYM	66. Brown bear (<i>Ursus arctos</i>) URS.	AK
15. Bechstein's bat (Myotis bechsteinii)	MBE	Family: Canidae 67. Wolf (Canis lupus) CAL	LID
16. Natterer's bat (Myotis nattereri)	MYN		
17. Geoffroy's bat (Myotis emarginatus)	MEM MYS	68. Red fox (Vulpes vulpes) VU 69. Raccoon dog (Nyctereutes procyonoides) NYP	
18. Whiskered bat (<i>Myotis mystacinus</i>) 19. Brandt's bat (<i>Myotis brandtii</i>)	MYB	Family: Mustelidae	KO
20. Pond bat (<i>Myotis dasycneme</i>)	MDS	70. Badger (<i>Meles meles</i>) MEM	ET
21. Daubenton's bat (<i>Myotis daubentonii</i>)	MDA	71. Otter (<i>Lutra lutra</i>) LUT	
22. Parti-coloured bat (<i>Vespertilio murinus</i>)	VMU	71. Otter (Eutra tutra) 72. Pine marten (Martes martes) MAM.	
23. Northern bat (<i>Eptesicus nilssonii</i>)	ENI	73. Beech marten, stone marten (<i>Martes foina</i>) MAR	
24. Serotine (<i>Eptesicus serotinus</i>)	ESE	74. Western polecat (<i>Mustela putorius</i>) MU	
25. Common pipistrelle (<i>Pipistrellus pipistrellus</i>)	PIP	75. Steppe polecat (<i>Mustela eversmanni</i>) MU	
26. Soprano pipistrelle (<i>Pipistrellus pygmaeus</i>)	PPY	76. Stoat (<i>Mustela erminea</i>) MU	
27. Nathusius' pipistrelle (<i>Pipistrellus nathusii</i>)	PIN	77. Weasel (<i>Mustela nivalis</i>) MU	
28. Greater noctule (<i>Nyctalus lasiopterus</i>)	NLA	78. American mink (<i>Mustela vison</i>) MUV	
29. Noctule (<i>Nyctalus noctula</i>)	NYN	Family: Felidae	
30. Leisler's bat (<i>Nyctalus leisleri</i>)	NYL	79. Lynx (<i>Felis lynx</i>) FEL'	YN
31. Brown long-eared bat (<i>Plecotus auritus</i>)	PAR	80. Wild cat (Felis silvestris) FES	
32. Grey long-eared bat (<i>Plecotus austriacus</i>)	PAS	Family: Suidae	
33. Barbastelle (<i>Barbastella barbastellus</i>)	BAR		SC
Family: Leporidae		Family: Cervidae	
34. Rabbit (Oryctolagus cuniculus)	ORCU	82. Elk, moose (Alces alces) AL	ΑL
35. Cape hare (Lepus capensis)	LECAP	83. Roe deer (Capreolus capreolus) CA	CA
36. Mountain hare (<i>Lepus timidus</i>)	LETIM	84. Red deer (Cervus elaphus) CER	EL
Family: Sciuridae		85. Sika deer (Cervus nippon) CER	RNI
37. Red squirrel (Sciurus vulgaris)	SCVUL	86. Fallow deer (<i>Dama dama</i>) DAI	DA
38. European souslik (Spermophilus citellus)	SPECI	Family: Bovidae	
39. Spotted souslik (Spermophilus suslicus)	SPESU	87. European bison (Bison bonasus) BIS	
40. Alpine marmot (Marmota marmota)	MARMO	88. Southern chamois (Rupicapra rupicapra) RUR	
Family: Castoridae		89. Mouflon (Ovis ammon) OVA	AМ
41. Eurasian beaver (<i>Castor fiber</i>)	CAFIB		
Family: Cricetidae 42. Common hamster (<i>Cricetus cricetus</i>)	CRICRI		
Family: Arvicolidae	CKICKI		
43. Muskrat (<i>Ondatra zibethicus</i>)	ONDZI		
44. Bank vole (<i>Clethrionomys glareolus</i>)	CLEGL		
45. Water vole (Arvicola terrestris)	ARTER		
46. Tatra pine vole (<i>Pitymys tatricus</i>)	PITAT		
47. Common pine vole (<i>Pitymys subterraneus</i>)	PITSU		
48. Snow vole (<i>Microtus nivalis</i>)	MINIV		
49. Root vole (<i>Microtus oeconomus</i>)	MIECO		
50. Field vole (<i>Microtus agrestis</i>)	MIAGR		
51. Field mouse (Microtus arvalis)	MIARV		
• /			

With a degree of approximation, the ranges of 11 species can be regarded as confined to Europe. These are: western hedgehog (*Erinaceus europaeus*), alpine shrew (*Sorex alpinus*), Miller's water shrew (*Neomys anomalus*), barbastelle (*Barbastella barbastellus*), spotted souslik (*Spermophilus suslicus*), Alpine marmot (*Marmota marmota*), Tatra pine vole (*Pitymys taricus*) (see above), common pine vole (*Pitymys subterraneus*), pygmy field mouse (*Apodemus microps*), common dormouse (*Muscardinus avellanarius*) and European bison (*Bison bonasus*).

Tab. 3. Species richness of Polish mammals by order and family.

Taxon	Number of species
Order: Insectivora	11
Erinaceidae (hedgehogs)	2
Talpidae (moles)	1
Soricidae (shrews)	8
Order: Chiroptera	22
Rhinolophidae (horseshoe bats)	2
Vespertilionidae (vespertilionid bats)	20
Order: Lagomorpha	3
Leporidae (hares and rabbits)	3
Order: Rodentia	29
Sciuridae (squirrels)	4
Castoridae (beavers)	1
Cricetidae (hamsters)	1
Arvicolidae (voles)	9
Muridae (rats and mice)	8
Zapodidae (birch mice)	2
Gliridae (dormice)	4
Order: Carnivora	15
Ursidae (bears)	1
Canidae (dogs)	3
Mustelidae (weasels and others)	9
Felidae (cats)	2
Order: Artiodactyla	9
Suidae (pigs)	1
Cervidae (deer)	5
Bovidae (cattle)	3

The ranges of the other species extend considerably beyond Europe and are associated with the whole of Eurasia or a part of this continent. They can also be found on other continents (Table 2).

The ranges of Polish mammals outside the Palaearctic. Secondary ranges. Alien species

Some Polish mammals can be found far away from the Palaearctic, in the Oriental Subkingdom (Paleotropical Kingdom), in North America (Nearctic Realm = Nearctic Kingdom), South America (Neotropical Kingdom) and even in New Zealand, on the Solomon Islands, in Australia (Australian Kingdom), Oceania, in Tasmania, Fiji, Hawaii and the Kerguelen Islands.

The occurrence of other species, such as the mountain hare (*Lepus timidus*), in the Arctic is associated with the Alaskan tundra zone as far as Labrador and Greenland.

Some 'Polish' species can be found on the Australian continent (Australian Kingdom) and the Holoantarctic Kingdom, which apart from the Antarctic includes New Zealand, Tasmania and Oceania. These are: the wild boar (*Sus scrofa*), introduced into Australia, Tasmania and New Zealand as a game animal, which is also found on many of the islands in the area extending from Malacca to the Solomon Islands; the fallow deer (*Dama dama*), introduced into Australia and on

some Oceanian islands (New Zealand, Fiji); the sika deer (*Cervus nippon*), introduced into New Zealand and Australia, the red deer (*Cervus elaphus*), introduced into Australia and New Zealand; the western hedgehog (*Erinaceus europaeus*), introduced into New Zealand; as well as accidentally introduced synanthropic rodents: the eastern house mouse (*Mus musculus*), the black rat (*Rattus rattus*) and the brown rat (*Rattus norvegicus*); and the carnivores: stoat (*Mustela erminea*) and weasel (*Mustela nivalis*), introduced into New Zealand.

The ranges of 25 species stretch as far as South-East Asia (Oriental Subkingdom) (Table 2 & 4). They are associated with the Far Eastern Provinces of Taiwan, Kashmir-Punjab, Sino-Burman and Indo-Malayan. They include one species of shrew, 9 species of bat, 6 rodent species, 5 carnivore species and 4 species of even-toed ungulates (artiodactylous) (Table 2). Apparently, the ranges of most of them (as many as 18) reach the Kashmir-Punjab Province, while 12 reach the Sino-Burman Province and 8 can be found in Taiwan. The Indo-Malayan Province, which includes the Indian Peninsula, the Indochina Peninsula, the Philippines, the Malayan Archipelago, New Guinea, Melanesia, Micronesia and islands in the Pacific within the tropical belt is the limit of distribution of 9 species: the serotine bat (*Eptesicus serotinus*), 4 species of rodents, the otter (*Lutra lutra*), the wild boar (*Sus scrofa*), the red deer (*Cervus elaphus*) and the sika deer (*Cervus nippon*).

Tab. 4. Number of species with ranges extending beyond the Palaearctic

Unit of zoogeography	Number of species
Holarctic Kingdom	
Nearctic Realm	21
Paleotropical Kingdom	
Oriental Subkingdom	25
Neotropical Kingdom	9

North America (Nearctic Kingdom) supports 21 species of mammals whose ranges include the area of Poland. These are: three species of Lagomorpha (rabbit Oryctolagus cuniculus, cape hare Lepus capensis, mountain hare Lepus timidus), 5 species of rodents (including the muskrat Ondatra zibethicus), 6 species of Carnivora (brown bear Ursus arctos, wolf Canis lupus, red fox Vulpes vulpes, stoat Mustela erminea, weasel Mustela nivalis, American mink Mustela vison) and 7 species of even-toed ungulates (artiodactylous), including the roe deer (Capreolus capreolus), elk (Alces alces) and red deer (Cervus elaphus); all of which migrated into North America from north-eastern Asia using a land bridge that existed in the Pleistocoene where the Bering Strait is now. The red deer was later introduced into South America, Australia and New Zealand. The other 'Polish' ungulates in North America are the wild boar (Sus scrofa), sika deer (Cervus nippon), fallow deer (Dama dama) and mouflon (Ovis ammon) (Komosińska & Podsiadło 2002, Goszczyński 1995, Goszczyński et al. 1994, Andrzejewski & Pielowski 2003, Wilson & Reeder 1993).

Ten 'Polish' mammal species are also distributed in South America (Neotropical Kingdom). This Kingdom consists of the southernmost parts of Florida, the Pacific shores of Mexico, Central America, the Caribbean islands, Revilla Gigedo and the Galapagos Islands, and South America down to approximately 30° southern latitude. Such a wide distribution is characteristic of: two species of *Lagomorpha* (rabbit *Oryctolagus cuniculus*, cape hare *Lepus capensis*), three species of rodents, the roe deer, the red deer, the fallow deer, the mouflon and the wild boar.

Five of these species: the rabbit, the cape hare, the roe deer, the red deer and the fallow deer, were deliberately introduced onto the South American continent. Often these ranges are not compatible with the natural ranges of these animals, who were transported far away from their primary areas of distribution due to deliberate action by man or range expansion. Many other species were spread on other continents in the same way. The directions of their expansion and introduction are presented in Table 5.

Tab. 5. Range changes of some species of Polish mammals; ** – successful reintroductions in recent years have increased the range of the beaver in Poland. Data source: Pucek (1984), Nowak (1971), Głowaciński (2001), Komosińska & Podsiadło (2002).

No.	Species	Introduction		Invasion		Increase in natural range		Reduction of range	
		from	to	from	to	from	to	where?	how?
1	2	3	4	5	6	7	8	9	10
1	Western hedgehog	Europe	New Zealand						
2	Rabbit			Europe	Australia, New Zealand, North America, South America (Chile)				
3	Cape hare	Europe	North America, South America (Chile)						
4	Muskrat	North America	Europe	North America	Europe , Asia, in all directions				
5	Eurasian beaver	Northern Eurasia	Poland**, Austria, Germany, Switzerland, France						
6	Black rat			South-Eeast Asia	cosmopolitan, global fauna				
7	Brown rat			North-East Asia	cosmopolitan, global fauna				
8	American mink			North America	Northern Eurasia				
9	Stoat	Palaearctic, Nearctic	New Zealand						
10	Weasel	Palaearctic, Nearctic	New Zealand						
11	Western polecat					Northern Europe	North-East Europe		
12	Elk (moose)	Eurasia, North America	New Zealand			Europe, Asia. North America	Europe, Northern Asia		
13	Red deer	Palaearctic	North America, Argentina, Australia, New Zealand						
14	Sika deer	East Asia	Europe, Madagascar, New Zealand, Australia, Japan, Azerbaijan						
15	Roe deer	Eurasia	North America, South America			Euroasia			

1	2	3	4	5	6	7	8	9	10
16	Fallow deer	Asia Minor, Mesopotamia	Europe, North America, South America, Australia, Oceania, New Zealand, Africa, Fiji						
17	Wild boar	Europe, Asia	North America, South America, Central America, New Zealand, Solomon I., Tasmania, Ceylon, Sudan, Australia			in various directions along its Euroasian range			
18	Raccoon dog	Northern Asia	Europe, Central Asia		expansion within Euroasian range				
19	Mouflon	Corsica, Sardinia	Central Europe, Iberian Pen., Crimea, NAm, SAm, Hawaii, Kerguelen I.						
20	European bison					in the course of reintroduction and restitution in Poland and the Caucasus			
21	Southern chamois	Europe	Czech Sudetes, New Zealand						
22	European souslik							Europe	Reduced abundance throughout its range in Central Europe
23	Spotted souslik							Europe	Disappearing Polish population associated with the River Bug
24	European mink							Europe	Extinction in Poland

There are several reasons behind these range changes. They may have been introduced into foreign habitats as game animals, one example being the wild boar (*Sus scrofa*), which was introduced, as described above, into North and South America and also into Australia, Tasmania and New Zealand for this purpose. This also accounts for the presence of the fallow deer, an Asian species which was introduced into Europe, and more precisely into the Mediterranean region, by the Phoenicians and later by the Romans. The Phoenicians used the fallow deer (*Dama dama*) as a sacrificial animal. It is currently distributed nearly all over Western and Central Europe. It was introduced into Poland as a valuable game species in the Middle Ages. Thanks to its considerable adaptability, it has also been introduced into other continents (Africa, North and South America, Australia) and some islands in Oceania (New Zealand, Fiji).

The southern chamois (*Rupicapra rupicapra*), a montane species, was also introduced into New Zealand. Another species associated with montane habitats, the mouflon (*Ovis ammon*), was also introduced as a game animal into many areas in continental Europe as well as the Americas and Hawaii.

The Polish mammalian fauna includes two completely alien species native to North America³: the muskrat (*Ondatra zibethicus*) and the American mink (*Mustela vison*). The expansion of the muskrat across Europe and Asia over the last century is a spectacular example of a species rapidly increasing its range. A few individuals were brought to a Czech locality from Cincinnati, Ohio, in 1905. The animals escaped from captivity and expansion began in all directions at a rate of about 25 km a year. In 1924 the muskrat was seen within the Polish borders and by 1958 it had extended its range to cover the entire territory of Poland (Nowak 1971).

The other alien species, the American mink (*Mustela vison*), is very similar to its European cousin, the European mink (*Mustela lutreola*). Since 1930 it has been introduced into the British Isles, Iceland and Eastern Europe on several occasions. Some individuals also escaped from fur farms. The populations of the American mink have grown in size so much in certain areas (including Poland) that the original populations of the European mink have been pushed out of these areas (Głowaciński ed. 1992, Głowaciński ed. 2001).

The stoat (*Mustela erminea*), the weasel (*Mustela nivalis*) and the western polecat (*Mustela putorius*), three species of the *Mustelidae* family, have also increased their ranges. The stoat and the weasel have been introduced into New Zealand. Natural expansion of the western polecat (*Mustela putorius*) towards the north-east in Northern Europe was also observed in the previous century.

Conversely, the ranges of certain mammalian species have shrunk (Lidicker 1985). Such species include two species of souslik: the European souslik (*Spermophilus citellus*) and the spotted souslik (*Spermophilus suslicus*) (Table 5).⁴

There is a general decrease in the abundance of souslik populations in Eastern and Central Europe (Hoffmann et al. 2003, Afanasev 1960).

Division of the total range of a species according to biogeographical units of the western and eastern Palaearctic

The Western Palaearctic. The range of occurrence of any species is associated with certain habitat-related and biotic conditions, which vary considerably between species. In their extensive ranges, mammals occupy a variety of biotopes. Depending on habitat conditions in a given segment of the range, a taxon prefers some localities within that area. These choices

³ Reports of the raccoon (*Procyon lotor*) penetrating into Poland are increasingly frequent now. The raccoon occurs naturally from southern Canada to Panama. It has been introduced into Europe and can be found in Germany and on the territory of the former Soviet Union.

⁴ More examples of Polish mammals with regressive ranges are described in a later section.

result in a particular distribution of the individuals, which are always found in places where the habitat conditions are within the scope of their ecological tolerance.

The 13 provinces that represent the biogeographical units of the Western Palaearctic encompass most ranges and areas of occurrence of Polish mammals (Fig. 3). Since the entire fauna of Poland belongs to the Central European Province, the ranges of the 89 species of mammals are largely confined to Central Europe. The ranges of 77 species extend further south into the Submediterranean Province, while 69 species have a part of their ranges in the Atlantic Province at the western end of the Palaearctic. The latter means that nearly 80% of the species are associated with the Atlantic shores of Western and North-Western Europe.

The ranges of 60 species are associated with the Pontic (steppe) Province of south-east Europe. This Province surrounds the Black Sea in the north and west (Fig. 3), also including the western regions of Podole, the Hungarian Lowlands, southern Moravia and the eastern part of Lower Austria.

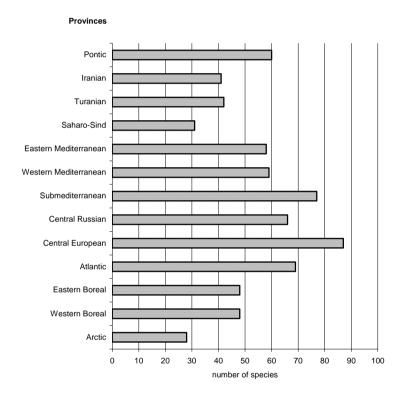


Fig. 3. Number of species associated with the provinces of the Western Palaearctic.

The ranges of 66 species extend into the Middle Russian Province, bordering Poland in the east. This means that the eastern limits of the ranges of 21 Polish mammals end in the east of Europe but do not reach into Middle Russia. This group of species comprises 3 species of shrew, 5 bat species, the rabbit (*Oryctolagus cuniculus*), the 2 species of souslik, the alpine marmot (*Marmota marmota*), the Tatra pine vole (*Pitymys tatricus*), the snow vole (*Microtus nivalis*), the pygmy field mouse (*Apodemus microps*), the beech marten (*Martes foina*), the steppe polecat (*Mustela eversmanni*), the fallow deer (*Dama dama*), the European bison (*Bison bonasus*), the southern chamois (*Rupicapra rupicapra*) and the mouflon (*Ovis ammon*).

The two northern provinces of the Eurasian continent situated south of the Arctic, i.e. the Eastern and Western Boreal Provinces, support 48 species of mammals. Thus, the ranges of a half of Polish mammals extend into the northern zone of Eurasia. These two provinces are floristically much richer than the Arctic Province, with boreal coniferous forests as the prevailing type of vegetation. Ground cover is more or less developed, depending on the degree of shading of the forest floor. The proportion of dwarf shrubs, mosses and lichens increases with the severity of the climate. A large part of the zone of boreal coniferous forests is situated in the permafrost area (Mekaev 1987). The following species do not reach this far: the eastern hedgehog (*Erinaceus concolor*), 4 out of 8 species of shrew, 9 out of 22 species of bat, 2 species of souslik, Alpine marmot, hamster (*Cricetus cricetus*), Tatra pine vole, common pine vole, snow vole (*Microtus nivalis*), field mouse (*Microtus arvalis*), pygmy field mouse (*Apodemus microps*), garden dormouse (*Eliomys quercinus*), forest dormouse (*Dryomys nitedula*), edible dormouse (*Glis glis*), common dormouse (*Muscardinus avellanarius*), beech marten (*Martes foina*), steppe polecat (*Mustela eversmanni*), lynx (*Felis lynx*), wild boar, sika deer, fallow deer, European bison, southern chamois and mouflon.

Almost 70% to 90% of the species of Polish mammals can also be found in the warm and temperate climate zones of the Submediterranean, Western Mediterranean and Eastern Mediterranean provinces (Fig. 3).

Species occurring in the Irano-Turanian area account for about 50% of the Polish mammals. This area, represented in the division of the Western Palaearctic by the Iranian and Turanian Provinces, is situated in its entirety outside Europe. According to various authors, the two provinces extend from Anatolia, to the Iranian Upland, the Caspian and Turanian Lowlands, the deserts of Kara Kum and Kyzyl Kum, the Pamir, Tibet as far as the Gobi desert (Podbielkowski 1991, Formozov 1965). The Turanian and Iranian Provinces share 42 and 41 species with Poland, respectively.

The provinces sharing the least species with the area of Poland are those representing the geographical and climatic extremes, namely, the Arctic, Saharo-Sind (Saharo-Arabian) and Macaronesian provinces (Figs 3 & 4). The Arctic province comprises Greenland, Iceland, Jan Mayen, Faroe Islands, Spitsbergen, Bear Island, Franz Josef Land, the northernmost treeless expanses of the Scandinavian Peninsula, Eastern Europe, Siberia and North America, and all islands north of these lands. The southern border of this province is the forest edge. Obviously, the extremely unfavourable climatic conditions which limit the occurrence of animals have a decisive influence on population abundance as well as species composition. The Arctic province is situated within the ranges of 28 species of mammals found in Poland.

The south-western edge of the Palaearctic is formed by the Saharo-Sind (Saharo-Arabian) and Macaronesian provinces. The former includes the Sahara, the deserts of the Arabian Peninsula, the southern edge of Belujistan and the Thar desert. The characteristics of the flora and vegetation (with deserts and semi-deserts as the prevalent plant formations) and the climatic conditions in parts of this province drastically reduce the quantitative and qualitative composition of the fauna. This province forms part of the ranges of 31 species, or 36%, of the Polish mammalian fauna.

The Macaronesian Province at the south-western extreme of the Palaearctic comprises the Atlantic islands of Cape Verde, Canary Islands, Madeira and Azores. The flora of these islands is composed of a number of Mediterranean elements but there are also Boreal, Palaeotropical or even Neotropical elements. The considerable habitat diversity has resulted in the development of many different plant formations, including laurel forests, moist subtropical forests, semi-deserts and alpine plants. The mammalian fauna of this Province has 11 species in common with the mammalian inventory of Poland: the eastern hedgehog (*Erinaceus concolor*), 5 species of bat, the rabbit, rats, weasel and mouflon (Table 2, Fig. 4).

Provinces

The territories of three provinces: the Western Mediterranean, the Eastern Mediterranean, the Saharo-Sind, the Turanian and Iranian Province and the Macaronesian Province have been referred to as the Pramediterranean Subkingdom by some authors (Podbielkowski 1991). This subkingdom extends latitudinally from the Atlantic islands to the Mediterranean basin, North Africa and Western Asia, as far as the Gobi desert. Its flora developed on the shores of the vanishing Tetide sea and was influenced by Boreal and even East Asian floras. More tropical influences could be seen in Macaronesia and the Saharo-Sind area. There are also some associations with African and Peninsular floras that would testify to past floral exchanges between these areas. The question of faunal links between these Provinces remains open, as does the issue of present faunal exchange between these distant territories. What elements of the Polish fauna penetrate into these areas?

An analysis of faunal richness will show that provinces situated south of Poland, in southern Europe (south-western Palaearctic), differ in the number of species occurring there. There are considerable differences between, for example, the Western or Eastern Mediterranean Provinces and the Saharo-Sind or Irano-Turanian Provinces. The largest number of species that are also part of the Polish mammalian fauna can be found in two provinces of the Mediterranean basin: the Western Mediterranean and the Eastern Mediterranean Province (almost 60% of the attached list of species).

Indo-Malayan Sino-Burman Kashmir-Punjab Taiwanian Asian Montane Irano-Afghan Macaronesian Mediterranean Steppe Japanese Manchurian-Korean Furopean-Siberian 0 10 30 50 80 90 100 number of species

Fig. 4. Number of species associated with the provinces of the Eastern Palaearctic.

Eastern Palaearctic. This section of the paper deals with the distribution of Polish mammals in the Eastern Palaearctic Region (Fig. 2). First, the presence of species was considered with respect to the four largest units situated at the highest level of the hierarchy of

subdivision, that is the subregions (Fig. 5). All 89 species listed as occurring in Poland can also be found in the Boreal-Eurosiberian Subregion.

The ranges of almost as many (85) species extend into the southern Mediterranean-Asian Subregion. The above findings imply that nearly all ranges (98%) of our mammals extend (wholly or partly) to the southern limits of the Palaearctic and are associated with the Mediterranean zone and may also occupy more or less extensive areas in the Balkan Peninsula, around the Caspian Sea, in Persia, Asia Minor, Middle and Central Asia. In phytogeographical terms, these species can be regarded as a Mediterranean-Irano-Turanian "linking" element. The large number of species belonging to this element may testify to a rather close faunal relationship between these Provinces.

Finally, the Himalayan-Manchurian Subregion shares 50 mammal species with the area of Poland (Fig. 5).

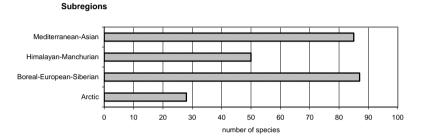


Fig 5. Number of species associated with the subregions of the Eastern Palaearctic

Figure 4 presents the numbers of mammalian species shared between the area of Poland and the Provinces of the Eastern Palaearctic, which are lower-order spatial units. A total of 13 provinces were considered. All species reach the Euro-Siberian Province.

Further east towards East Asia, Shcherbakov, who is the author of this division, distinguishes the Asian Montane province, in which he includes Gissaro-Alai, Tien-Shan and Pamir. This region shares 51 species (59%) of mammals with the area of Poland.

The Manchurian-Korean Province in East Asia extends from the Amur in the north to the tropic of Capricorn in the south and from the upper Huang-He and the eastern slopes of the Himalayas in the west to the Korean Peninsula, Sichote-Alin, Sakhalin and the Pacific coast in the east. This province supports 48 species of Polish mammals.

The Japanese Isles are distinguished as a separate province in East Asia. This region shares 32 species with Poland: 4 species of shrew, 10 species of bat, the mountain hare (*Lepus timidus*), the red squirrel (*Sciurus vulgaris*), 5 species of rodents, the brown bear (*Ursus arctos*), the wolf (*Canis lupus*), the red fox (*Vulpes vulpes*), the raccoon dog (*Nyctereutes procyonoides*), the badger (*Meles meles*), the otter (*Lutra lutra*), the stoat (*Mustela erminea*), the weasel (*Mustela nivalis*), the American mink (*Mustela vison*), the wild boar (*Sus scrofa*) and the sika deer (*Cervis nippon*) (Table 1, Fig. 4).

At the lowest level of subdivision of the Eastern Palaearctic are 15 Subprovinces (Fig. 6). All species of Polish mammals occur in the Central European Subprovince and 85 can be found in Eastern Europe.

Next in the order of subprovinces ranked according to the number of species shared with Poland are the steppe subprovinces: Transcarpathian (with 70 species), Western Mediterranean, Eastern Mediterranean, Pontic and Caucasian (about 60 species). Thus, species with ranges reaching the southern part of the Palaearctic come out as most abundant (Fig. 6).

A similar number of species is shared between the Danubian Subprovince and the Western-Siberian Subprovince (Fig. 6).



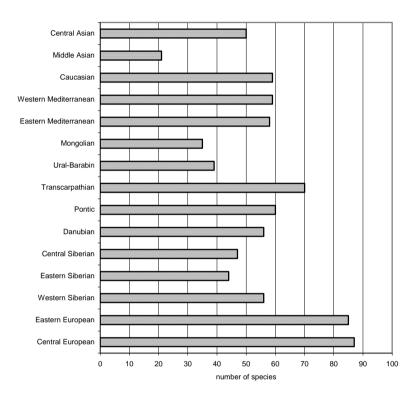


Fig. 6. Number of species associated with the subprovinces of the Eastern Palaearctic.

The Western Siberian, Central Siberian and Central Asian Subprovinces support a slightly smaller number of Polish species (44-50) with 21 species reaching the Central Asian Montane Subprovince.

Changes in natural range boundaries due to anthropogenic impacts

When discussing the natural boundaries of Polish mammals' ranges, it has to be emphasised that some of them have been modified, especially in the 20th century. These changes are the result, on the one hand, of the retreat of species from some areas and a decline of their populations and, on the other, of the appearance of new alien species that are expansive and thus represent a threat to the indigenous taxa. These two processes are reflected in the dynamics of range development. Some changes are anthropogenic, due to the introduction of alien species into previously unoccupied areas. One can say that the initial ranges of some species have changed owing to the penetration of the species into new territories. Accordingly, secondary ranges need to be listed for many species which are the result of the species spreading over increasingly larger areas. The descriptions of species ranges presented in this paper together with their divisions according to the accepted system of zoogeographical units determine their extent in the Palaearctic. The ranges of most Polish mammals are confined to Europe and Asia. Many have changed due to anthropogenic impacts (Table 5).

Changes in species ranges are also the result of the introduction or reintroduction of species into new areas. Introduced species can be divided into two groups. One includes those species which were introduced into nature in other countries and have spread into Poland in the course of their subsequent expansion on the European continent. The other group consists of species introduced directly into Poland (Andrzejewski & Pielowski 2003). There are several examples of successful introductions or reintroductions of mammals in Poland (Table 5):

- 1. The fallow deer (*Dama dama*) whose original range extended over the Mediterranean regions of Europe, Africa and the Middle East as far as Iran, has been acclimatised in various parts of our continent, which has resulted in a secondary expansion of its range. The fallow deer was introduced into Poland as early as 17th century and now occurs in multiple small-sized populations. It has also been introduced onto other continents: North and South America, Australia, Oceania, New Zealand, Africa and the island of Fiji.
- 2. The sika deer (*Cervus nippon*) originally inhabited East Asia. It has been acclimatised in many European countries, including Poland (twice in the 19th and 20th centuries). At present there are two local micropopulations in Poland showing no tendency to migrate. In its secondary range, the sika deer is also beginning to spread to other continents and areas, such as Madagascar, New Zealand, Australia, Azerbaijan and Japan.
- 3. The mouflon (*Ovis ammon*) could originally be found only on the islands of Corsica and Sardinia. In the 19th and early 20th centuries, mouflons were introduced into numerous faunal refuges in Central Europe, the Iberian Peninsula and the Crimea as well as in the U.S.A. (California, Texas), South America, Hawaii and the Kerguelen Islands. Mouflons were first introduced into Poland in 1901. At present they occur in the Sudetes region.
- 4. The muskrat (*Ondatra zibethicus*) spread to Poland in the course of its invasion. It had been brought into Czech territory from North America for breeding on fur farms. Having escaped from captivity, the muskrat was first seen on Polish territory as early as 1924 and subsequently reached high densities characteristic of an invading species in the 1930's and 1940's. The muskrat has thus become a component of the European and Polish fauna, extending its natural North American range to other continents (Europe and Asia).
- 5. The eurasian beaver (*Castor fiber*) was an endangered species in Poland until quite recently, surviving only in residual populations in the north-east of the country. At present the populations have been restored and transferred to various sites across the country and the species is no longer under direct threat of extinction. Its range in Europe has been artificially extended in Germany, Switzerland and France and the beaver is now expanding its Eurasian distribution.
- 6. The raccoon dog (*Nyctereutes procyonoides*) the natural range of this canine predator is in east Asia, from Manchuria and Ussuri to China and Japan, to Indochina. It spread to Poland from ex-Soviet republics, where it had been acclimatised since the 1930's. The raccoon dog was first encountered in Poland in 1955 and has since then become abundant in forests, especially along rivers and lakes. At present it occurs in the whole of Europe and Central Asia. A new, large secondary range of this species was later formed in Europe through planned introduction over a period of 30 to 40 years and a couple of new sites were established in Central Asia in the same way. At the same time, natural spread of the species occurred and both these processes led to the development of a new continuous range in the western part of the former Soviet Union in the early 1960's. Raccoon dogs were first seen in eastern Poland at two locations in 1955. In 1962 and 1963 raccoon dogs were traced and shot in the west and south of Poland. The Atlas of Distribution of Mammals in Poland (Pucek & Raczyński, 1983) shows sites where the raccoon dog has been found all over Poland.
- 7. The American (*Mustela vison*) mink was introduced into Europe in the first half of the 20th century for breeding in fur farms. Its spread into the wild followed its escape from captivity.

The species appeared in Poland in the 1960's. The American mink is considered to have ousted the European mink from Poland to complete extinction, through rapid invasion and spread into aquatic habitats. The American mink has expanded its original range from a North American one to a Eurasian one, with the formation of a secondary range of the in the wild in Europe and Asia. At the same time the range of the European mink in Europe and Asia has shrunk. The European mink disappeared from the area of Poland in the 20th century. According to research data from specialists in this species, it was last seen in the 1930's.

Range reduction may also be seen over time, apart from range expansion. Three species whose ranges have decreased in Europe or which have completely disappeared from Poland have already been mentioned. These are: the European mink, the European souslik and the spotted souslik. More examples of population decrease and reduction in the area of range among Polish mammals can be provided. While data regarding range dynamics in the world are usually lacking, there is evidence pointing to the threat of extinction of those species and the need to protect them.

- 1. The garden dormouse (*Eliomys quercinus*) is the most critically endangered rodent species in Poland. It occurs in small isolated populations. There are data suggesting decreasing abundance of the garden dormouse both in Poland and in the neighbouring countries. As the current distribution of this species in Poland is poorly known, it is difficult to determine whether the range is generally regressive.
- 2. The forest dormouse (*Dryomys nitedula*) is a Eurasian species with a rather large insular distribution that reaches its north-western limit in Poland. While no definitive statements can be made, it can be supposed that the partitioning of the area occupied by this species along the north-western limit of its range on Polish territory is associated with the possibility of extinction of the resulting minute isolated populations.
- 3. The spotted souslik (*Spermophilus suslicus*) is a relic species of Pontic origin whose range covers Central and Eastern Europe. It has been present in Poland for a long time, occupying a stable territory between the Rivers Wieprz and Bug. Its abundance has been decreasing and there is a dwindling enclave relic population in the Zamość region (south-east Poland). This species inhabits steppe areas. In 1953-1954 it was registered at 143 sites with a total population of 70,000. Since then the population size has been constantly decreasing and the area occupied by the species has been reduced by more than a half of its original size (Głowaciński ed., 2001, Pucek 1989). The westernmost limit of the range is east Poland and the border between Russia and north-east Rumania.
- 4. The European souslik (*Spermophilus citellus*) is a Eurasian species that reaches Manchuria and Korea at the south-eastern tip of its range. This species has died out in its only relic refuge in Poland, in the Opole region [in the south west], which marked the northern limit of its range. The abundance of this species is rapidly falling throughout its range, which is mostly due to habitat change. Regrettably, the last record of the European souslik in Poland dates back to 1973, with later data not containing any mention of finding a European souslik individual or traces of its activity in Poland. It is therefore considered extinct. Some individuals are known to have survived in Saxony until the 1980's. Apart from central and eastern Europe, the European souslik is distributed throughout East Asia as far as China.
- 5. The alpine marmot (*Marmota marmota*) is an alpine species with a range confined to two populations in the Alps and Tatra Mountains. The Tatra population numbers 150-200 individuals. A slight increase in population size has been seen over the last half of the century, but high annual variations and the stopping of expansion of the territory occupied by this species still place it among species at high risk of extinction.
- 6. The southern birch mouse (Sicista subtilis) is a Eurasian species which was first encountered in Poland in 1994 at one site in the south-east. The range changes and

development dynamics of this rather rare species are not clear. It has been listed as an extinct species in Austria.

- 7. The edible dormouse (*Glis glis*) is another Eurasian species. studies in north-western Poland (Pomerania, Great Poland [Wielkopolska], Ziemia Lubuska [Lubus Land]) in the 1990's revealed that the edible dormouse was extinct at most sites there. There is a lack of detailed data on the development of populations in the world. It has been declared a protected species, close to extinction and is protected under the Berne Convention. It is also found on the Red List of IUCN.
- 8. The southern chamois (*Rupicapra rupicapra*) is a montane European and West Asian species occupying several disjunct areas in the European mountains (Cantabrian Mts., Pyrenees, Alps, Apennines, Balkan ranges, Carpathians) and the Caucasus and mountain ranges in Asia Minor. The Tatra chamois, which reaches the northern limit of its range in Poland, is a critically threatened species, found on the IUCN Red List. It is legally protected pursuant to the Berne Convention.

Species formerly regarded as common (cape hare *Lepus europaeus* and hamster *Cricetus cricetus*) are now listed among threatened species.

CONCLUSIONS

- 1. Taxonomically, the Polish mammalian fauna includes species belonging to 20 families, whose ranges extend well beyond the European borders.
- 2. The ranges of all species of Polish mammals are located in the Palaearctic, with some extending into other biogeographical regions.
- 3. Some Polish mammals are distributed on almost all continent. The rabbit (Oryctolagus cuniculus), cape hare (Lepus capensis), brown rat (Rattus norvegicus), black rat (Rattus rattus), red deer (Cervus elaphus), elk (Alces alces), wild boar (Sus scrofa) or the mouflon (Ovis ammon) are species with wide ranges and can consequently be regarded as elements of the 'fauna of the global continent'.
- 4. Many Polish mammal species have changed the size of their ranges through introduction, expansion, invasion or due to the effect of natural factors rather than man's purposeful activity. Some of the species have developed secondary (artificial, anthropogenic) ranges which are sometimes situated at a considerable distance from their natural ranges. Such range changes due to natural factors (active) or mediated by man have been demonstrated for the rabbit (Oryctolagus cuniculus), muskrat (Ondatra zibethicus), wild boar (Sus scrofa), raccoon dog (Nyctereutes procyonoides), stoat (Mustela erminea), western polecat (Mustela putorius), weasel (Mustela nivalis), American mink (Mustela vison), elk (Alces alces), roe deer (Capreolus capreolus), red deer (Cervus elaphus) and sika deer (Cervus nippon).
- 5. The ranges of about 60-80 (67%-90%) Polish mammals extend into Palaearctic provinces in the warm climate zone: Submediterranean, Eastern Mediterranean, Western Mediterranean, Atlantic, Pontic.
- 6. There are mammalian species whose ranges have decreased to the point of complete extinction (European mink *Mustela lutreola*, European souslik *Spermophilus citellus*).
- 7. The range of 28 (approx. 32%) Polish mammals extend into the coldest areas within the Palaearctic (Arctic Subregion).
- 8. The Provinces constituting the south-western limit of the Palaearctic (Macaronesia, Saharo-Sind Province) are penetrated by 11 (12%) and 31 (35%) Polish mammal species, respectively.
- 9. The steppe Provinces of the Palaearctic (Danubian, Pontic, Transcarpathian, Uralo-Barabin, Mongolian) share 81 (91%) of mammals with Poland.

10. The Asian provinces (Turanian, Irano-Afghan and Asian Montane) are penetrated by about 40-50 (45%-56%) of the species, with the greatest number found in the Asian Montane Province).

REFERENCES

- AFANASEV A. V. 1960. Zoogeografiya Kazakhstana. Na osnove razprostranienia mlekopitayushchikh. Izdatel'stvo Akademii Nauk Kazakhskoï U.S.S.R. 246 pp. [In Russian]
- ANDRZEJEWSKI R. & PIELOWSKI Z. 2003. Gospodarka łowiecka a różnorodność biologiczna. In: ANDRZEJEWSKI R. & WEIGLE A. (eds), Różnorodność biologiczna Polski, pp. 217–223. Narodowa Fundacja Ochrony Środowiska, Warszawa, 284 pp.
- CORBET G. B. 1978. The Mammals of the Palaearctic Region: a taxonomic review. British Museum (Natural History). Cornell University Press, London, 298 pp.
- CORBET G. B. & HILL J. E. 1991. A world List of Mammalian Species. 3rd Edition. Natural History Museum Publications. Oxford University Press, Oxford, 232 pp.
- FORMOZOV A.N. (ed.) 1965. Mlekopitayushchie U.S.S.R. Izdatel'stvo 'Mysl', Moscow, 438 pp. [In Russian]
- GENTNER V. G., NASIMOVICH A. A. & BANNIKOV A. G. 1961. Mlekopitayushche U.S.S.R.. Otryad parnokopytnykh i neparnokopytnykh. Ordo Artiodactyla (Owen, 1848). Vol. I –III. Gosudarstvennoe izdatel stvo 'Vyzhshaya shkola', Moscow, 776 pp. [in Russian]
- GŁOWACIŃSKI Z. (ed.) 1992. Polish Red Data Book of Animals. Państwowe Wydawnictwo Rolnicze i Leśne, Warszawa, 352 pp.
- GŁOWACIŃSKI Z. (ed.) 2001. Polish Red Data Book of Animals. Vertebrates. Państwowe Wydawnictwo Rolnicze i Leśne, Warszawa, 452 pp.
- GÖRNER M. & HACKETHAL H. 1987. Säugetiere Europas. Beobachten und bestimmen. Neumann Verlag Leipzig, Radebeul, 364 pp.
- GOSZCZYŃSKI J. 1995. Lis. Monografia przyrodniczo-łowiecka. Oikos, Warszawa, 137 pp.
- GOSZCZYŃSKI J., ROMANOWSKI J. & Zalewski A. 1994. Kuny. Oficyna Edytorska "Wydawnictwo Świat", Warszawa, 62 pp.
- GROMOVA N. M. & BARANOVOI G. I. (eds). 1981. Katalog mlekopitayushshchikh U.S.S.R. 'Nauka' .Acad.. Sci. U.S.S.R.. Zool. Inst., St. Petersburg, 455 pp. [in Russian]
- HOFFMANN I. E., MILLESI E., PIETA K. & DITTAMI J. P. 2003. Anthropogenic effects on the population ecology of European ground squirrels (*Spermophilus citellus*) at the periphery of their geographic range. Mammalian Biology 68: 205-213.
- KOMOSIŃSKA H. & PODSIADŁO E. 2002. Ssaki kopytne. Przewodnik. Wydawnictwo Naukowe PWN, Warszawa, 304 pp.
 LIDICKER W. Z. (ed.) 1985. Rodents. A World of Species of Conservation Concern. Occasional Papers of the IUCN Species Survival Commission (SSC). No. 4. IUCN- pp. 26-32. The World Conservation Union, Edmonton,
- KORNAŚ J. & MEDWECKA-KORNAŚ A. 2002. Geografia roślin. Wydawnictwo Naukowe PWN, Warszawa, 614 pp.
- MEKAEV J. A. 1987. Zoogeograficheskie kompleksy Evrazii . Izdatel'stvo 'Nauka', St. Petersburg, 125 pp. (in Russian) MITCHELL-JONES A. J., AMORI G, BOGDANOWICZ W., KRYŠTUFEK B., REIJNDERS P. J. H., SPITZENBERGER E., STUBBE M., THISSEN J. B. M., VOHRALIK V. & ZIMA J, 1999. The atlas of European mammals. Acadaemic Press, London, 482 pp.
- NIETHAMMER J. & KRAPP F. 1986. Handbuch der Säugetier Europas. Aula-Verlag, Wiesbaden, 384 pp.
- NOWAK E. 1971. The Range Expansion of Animals and its Causes. Polska Akademia Nauk . Instytut Ekologii. Zeszyty Naukowe, Warszawa, 3: 252 pp. [In Polish]
- PODBIELKOWSKI Z.1991. Geografia roślin. Wydawnictwa Szkolne i Pedagogiczne, Warszawa, 519 pp.
- PUCEK Z. (ed.). 1984. Klucz do oznaczania ssaków Polski. PWN, Warszawa, 386 pp.
- PUCEK Z. 1989. A Preliminary Report on Threatened Rodents in Europe. Rodents. A World Survey of Species of Conservation Concern. In: LIDICKER W Z. Jr. (ed.), Occasional Papers of the IUCN Species Survival Commission (SSC) 4: 26-32.
- PUCEK Z. & RACZYŃSKI J. 1983. Atlas rozmieszczenia ssaków w Polsce. PWN, Warszawa, 183 pp.
- SYROECHKOVSKIÏ E. E. & ROGACHEVA Ė. V. 1975. Zhivotnyï Mir U.S.S.R.. Izdatiel'stvo 'Mysl', Moscow, 440 pp. [In Russian]
- SZAFER W. & ZARZYCKI K. (eds). 1972. Szata roślinna Polski.. 2nd Edition., Vol. I. & II. PWN, Warszawa, 615 + 342 pp.
- SZCZERBAK N. N. 2003. Guide to the Reptiles of the Eastern Palaearctic. Krieger Publishing Company. Malabar, Florida, 252 pp.Tupikova N. V. 1969. Zoologicheskoe kartografirovanie. Izdatel'stvo Moskovskovo Universiteta, Moscow, 250 pp. [in Russian]
- UDVARDY M. D. 1969. Dynamic zoogography. Van Nostrand Reinhold Company, New York, 446 pp.

WILSON E. D. & REEDER D. A. 1993. Mammals species of the World. A taxonomic and Geographic Reference. 2nd Edition. Smithsonian Institution Press. Washington and London in association with the American Society of Mammologists. (SSC). No. 4. IUCN-The World Conservation Union. Edmonton, Alberta, Canada, 1002 pp.

WOŁOSZYN B. W. 2001. Bats of Poland. Distribution, habitat and conservation status. Publication of the Chiropterological Information Center. Institute of Animal Systematics and Evolution. Polish Academy of Sciences, Kraków, 86 pp.

STRESZCZENIE

[Zasięgi ssaków Polski na tle jednostek zoogeograficznych Palearktyki]

Kształt i wielkość areałów poszczególnych gatunków oraz ich zmiany są podstawą wszelkich wnioskowań natury biogeograficznej. Etapem poprzedzającym to wnioskowanie powinien być opis pełnego zasięgu umiejscawiający go w przyjętym podziale zoogeograficznym. Szczególnie interesujące wnioski można uzyskać, analizując powiązania zasięgów z konkretnymi terytoriami na kuli ziemskiej. Dotychczas nie opracowano całościowych map zasięgów dla wszystkich gatunków kręgowców, oddających zarówno strukturę wewnętrzną zasięgu jak i jego zarys ogólny. W niniejszej publikacji opisano pełne zasięgi każdego z 89 gatunków ssaków lądowych występujących w Polsce, co daje podstawę do dalszych analiz zoogeograficznych. Przedstawiona klasyfikacja zoogeograficzna posłużyć może również do ustalania korelacji między zasięgami roślin i zwierząt a przestrzennym zróżnicowaniem czynników środowiskowych, w efekcie do konstruowania podziałów regionalnych opartych na kryteriach florystycznych, faunistycznych i zróżnicowaniu geograficznym zasięgów.

Accepted: 2 May 2005